

October 24, 2024

Honorable City Council City of Detroit 1340 Coleman A. Young Municipal Center Detroit, Michigan 48226

#### Re: The Brownfield Redevelopment Plan for 7850 East Jefferson Avenue Phase V

Dear Honorable Council Members:

The enclosed Brownfield Plan for the 7850 East Jefferson Avenue Phase V Redevelopment Project (the "Plan") (Exhibit A) was submitted by the Detroit Brownfield Redevelopment Authority Board (the "DBRA") and to the Community Advisory Committee (the "CAC"). The Plan was considered and reviewed by the CAC at its September 11, 2024 meeting and a public hearing was held by the DBRA on October 1, 2024 to solicit public comments. The Committee's communication to the City Council and the DBRA, dated September 11, 2024 (Exhibit B), recommending approval of the Plan, including the excerpt of the minutes of the CAC meetings pertaining to the plan and the minutes the public hearing held by the DBRA, are enclosed for the City Council's consideration.

On October 23, 2024, the DBRA adopted a resolution (Exhibit C) approving the Plan and authorizing the submission of a copy of its resolution and the Plan to the City Clerk, together with a request that the Detroit City Council call a public hearing concerning the Plan and to take all other actions to approve the Plan in accordance with Act 381.

The Plan is now presented to the City Council for approval. The Detroit City Council will, after publication of the notices, hold a public hearing on the Plan. After the public hearing, the City Council shall determine whether the Plan constitutes a public purpose and, if so, may approve or reject the Plan or approve it with modifications.

#### **Project Introduction**

Ginosko Development Company is the project developer ("Developer"). The property comprising the eligible property consists of one parcel that is currently divided into 151 condominium units, consisting of 150 apartments in two new buildings, owned separately and rented to low-income tenants, plus one condo unit which will encompass an additional 33 apartment units in a future Building #3 for a total of 184 condos in the entire campus. The project seeking Brownfield TIF support is Condominium unit 151 will house Building #3 with a total of 33 apartments. It is the current Condo Unit 151, and its future 33 apartment units in Building #3 (also known as Phase V), that are the subject of this Brownfield Plan. All 33 new residential units will have two-bedrooms and each of the apartments will be approximately 1,200 gross square feet. 16 of the new residential units will be available at 80% of Area Median Income (AMI) and 17 of the units will be available at 120% of AMI. Additional amenities will include storage and shared laundry facilities and on-site parking. Residents will enjoy a landscaped park area near the Detroit River, created as part of the land balancing required for the project, as well as connecting sidewalks planned throughout the larger community. It is currently anticipated that construction will begin in 2024.

Honorable City Council October 24, 2024 2

The total investment is estimated to be \$9.3 million. The Developer is requesting \$4,849,258.00 in TIF reimbursement.

There are approximately 118 temporary construction jobs and approximately 3 permanent jobs are expected to be created by the project.

#### Property Subject to the Plan

The eligible property (the "Property") consists of one (1) parcel, 7850 East Jefferson Avenue, and is located on the south side of East Jefferson Avenue between Seyburn Street and Van Dyke Avenue in the East Riverfront neighborhood.

#### Basis of Eligibility

The Property is considered "eligible property" as defined by Act 381, Section 2 because (a) it was previously utilized for a commercial purpose; (b) is located within the City of Detroit, a qualified local governmental unit; and (c) the Property will be developed as Housing Property.

#### Eligible Activities and Projected Costs

The "eligible activities" that are intended to be carried out at the Property are considered "eligible activities" as defined by Sec 2 of Act 381, because they include Housing Development Activities (i.e. reimbursement to Developer to fill the financing gap associated with the development of housing units priced for Income Qualified Households (as defined by Section 2(z) of Act 381). The eligible activities are to be financed solely by the Developer. The DBRA will reimburse the Developer for the cost of approved eligible activities, but only from tax increment revenues generated and captured from the Property. No advances have been or shall be made by the City or the DBRA for the costs of eligible activities under this Plan. The eligible activities are estimated to commence within 18 months of approval of the Plan and be completed within 3 years.

#### Tax Increment Financing (TIF) Capture

The Developer desires to be reimbursed for the costs of eligible activities. Tax increment revenue generated by the Property will be captured by the DBRA and used to reimburse the cost of the eligible activities completed on the Property after approval of this Plan pursuant to the terms of a Reimbursement Agreement with the DBRA.

<ol> <li>Financing Gap (Project Rent Loss) *</li> </ol>	\$4,849,258.00
Total Reimbursement to Developer	\$4,849,258.00
2. Authority Administrative Costs	\$1,181,688.00
3. State Brownfield Redevelopment Fund	\$281,850.00
4. Local Brownfield Revolving Fund	\$1,565,123.00
TOTAL Estimated Costs	\$7,877,920.00

#### COSTS TO BE REIMBURSED WITH TIF

\* Note: Although the project has eligible activities of \$12,301,650 in Project Rent Loss, this Plan is only requesting \$4,849,258 in TIF Reimbursement, which is the maximum amount of TIF projected to be captured over 25 years.

The actual cost of those eligible activities encompassed by this Plan that will qualify for reimbursement from tax increment revenues of the DBRA from the Property shall be governed by the terms of the Reimbursement Agreement.

#### Other Incentives

The Developer is not seeking additional incentives.

#### DBRA's Request

The DBRA is respectfully requesting the following actions from the City Council:

a.) <u>October 29, 2024</u>

City Council adoption of the Resolution (Exhibit D), setting the 7850 East Jefferson Avenue Phase V Brownfield Redevelopment Plan public hearing, as approved by the Planning and Economic Development Standing Committee Chair and the City of Detroit Clerk, for November 14, 2024 at a requested time of 10:20 AM.

- b.) <u>November 14, 2024, requested time of 10:15 AM</u> Discussion with taxing jurisdictions regarding the fiscal impact of the Plan.
- c.) <u>November 14, 2024, requested time of 10:20 AM</u> Public Hearing at City Council's Planning and Economic Development Standing Committee concerning the 7850 East Jefferson Avenue Phase V Brownfield Redevelopment Plan.
- d.) <u>November 19, 2024</u>
   City Council adoption of the Resolution approving the 7850 East Jefferson Avenue Phase V Brownfield Redevelopment Plan (Exhibit E).

Sincerely,

С

tenn. Jes Konnak

Jennifer Kanalos Authorized Agent

City Clerk Marcel Todd Irvin Corley, Jr. David Whitaker Lakisha Barclift Marcel Hurt Jai Singletary Hassan Beydoun Kevin Johnson Raymond Scott Rico Razo Derrick Headd Brian Vosburg Malik Washington

EXHIBIT A

### CITY OF DETROIT BROWNFIELD REDEVELOPMENT AUTHORITY

## BROWNFIELD PLAN FOR THE 7850 E. JEFFERSON AVE PHASE V (BUILDING #3) PROJECT

Prepared by:

Ginosko Development Company 41800 W. 11 Mile Road, Suite 209 Novi, MI 48375 Contact Person: Nathan Keup Phone: 248.513.4900

ASTI Environmental 45 W Grand River Ave #501 Detroit, MI 48226 Contact Person: Tom Wackerman Phone: 810.559.5463

August 8, 2024

#### CITY OF DETROIT BROWNFIELD REDEVELOPMENT AUTHORITY BROWNFIELD PLAN

#### TABLE OF CONTENTS

#### I. INTRODUCTION

I-1

#### II. GENERAL PROVISIONS

A. Description of the Eligible Property and the Project	II-2
B. Basis of Eligibility	II-3
C. Summary of Eligible Activities	II-3
D. Estimate of Captured Taxable Value and Tax Increment Reven	ues, II-5
Impact of Tax Increment Financing on Taxing Jurisdictions	
E. Plan of Financing; Maximum Amount of Note or Bond	II-6
Indebtedness	
F. Duration of Plan	II-7
G. Effective Date of Inclusion	II-8
H. Displacement/Relocation of Individuals on Eligible Property	II-8
I. Local Brownfield Revolving Fund (LBRF)	II-8
J. State Brownfield Redevelopment Fund	II-8
K. Developer's Obligations, Representations and Warrants	II-8

#### III. ATTACHMENTS

A.	Site	Maps
----	------	------

- B. Legal Descriptions
- C. Project Description
- D. Letters of Support
- E. Estimated Cost of Eligible Activities
  - Table 1 Eligible Activities and Costs
  - Table 2 Housing TIF Eligible Activities
- F. TIF Tables

Table 3 Total Brownfield Tax Capture

- Table 4 Brownfield Plan Reimbursement
- G. Developer Background
- H. BSEED Acknowledgement of Receipt of Environmental Documents
- I. Incentive Information Chart for Detroit City Council
- J. Affordable Housing Plan

#### I. INTRODUCTION

In order to promote the revitalization of environmentally distressed and blighted areas within the boundaries of the City of Detroit, Michigan (the "City"), the City has established the City of Detroit Brownfield Redevelopment Authority (the "DBRA") pursuant to Michigan Public Act 381 of 1996, as amended ("Act 381").

The primary purpose of this Brownfield Plan (this "Plan") is to promote the redevelopment of, and private investment in, certain "brownfield" properties within the City. Inclusion of property within this Plan will facilitate financing of environmental response and other eligible activities at eligible properties and will also provide tax incentives to eligible taxpayers willing to invest in revitalization of eligible sites, commonly referred to as "brownfields." By facilitating redevelopment of brownfield properties, this Plan is intended to promote economic growth for the benefit of the residents of the City and all taxing units located within and benefited by the DBRA.

This Plan is intended to apply to the eligible property identified in this Plan and, if tax increment revenues are proposed to be captured from that eligible property, to identify and authorize the eligible activities to be funded by such tax increment revenues.

This Plan is intended to be a living document, which may be modified or amended in accordance with the requirements of Act 381, as necessary to achieve the purposes of Act 381. Except as provided herein, a subsequent change to the identification or designation of the developer or proposed use of the eligible property after the approval of this Plan by the governing body (as defined by Act 381) shall not necessitate an amendment to this Plan, affect the application of this Plan to the eligible property or impair the rights available to the DBRA under this Plan. The applicable sections of Act 381 are noted throughout the Plan for reference purposes.

This Plan describes the project to be completed (see Attachment C) and contains all of the information required by Section 13(2) of Act 381.

#### **II. GENERAL PROVISIONS**

#### A. Description of the Eligible Property (Section 13 (2)(h)) and the Project

The property comprising the eligible property consists of one (1) parcel at 7850 E Jefferson Avenue (the "Parcel"). The Parcel is currently divided into 151 condominium units, consisting of 150 apartments in two (2) new buildings, owned separately and rented to low-income tenants, plus one condo unit which will encompass an additional 33 apartment units in a future Building #3 for a total of 184 apartments in the entire campus (the "Development"). Condominium units 1 to 75 are located in Building #1 with a total of 75 apartments, condominium units 76 to 150 are located in Building #2 with a total of 75 apartments, and condominium unit 151 will encompass Building #3 with a total of approximately 33 apartments.

Condominium Unit 151, including all tangible personal property located thereon, and all adjacent roads, alleys, and public rights-of-ways will comprise the eligible property and are referred to herein collectively as the "Property."

Attachment A includes a location map and a site map of the Property. The Development is located on the south side of E Jefferson Avenue between Seyburn Street and Van Dyke (see Figure 1) in the City of Detroit, Michigan. The Development is located in an identified Qualified Opportunity Zone. Portions of the Development are currently under construction, but the improvements contemplated at the Property is a future phase of construction (see Figure 3). The Parcel is Zoned R6, and no change in zoning is required.

Address	7850 East Jefferson Avenue
Parcel ID	17000017.151
Acreage	0.00
Owner	GDC EAST JEFFERSON LLC 41800 W 11 MILE RD SUITE 209 NOVI, MI 48375
Legal Description	S JEFFERSON UNIT 151 WAYNE COUNTY CONDO PLAN NO 1177 "7850 EAST JEFFERSON" RECORDED L56967 P300, W C R 16036 SQFT 1.00% SPLIT ON12/21/2021 FROM 17000017

The legal description and other parcel information for the Property is outlined below.

The improvements to the Property (also known as Phase V of the Development) are the subject of this Plan and is hereinafter referred to as the "Project". The Project will include the construction of a new building (i.e. Building #3 in Figure 3), which will include a total of approximately 33 two (2) bedroom apartments. Each apartment unit in the Project will be approximately 1,200 usable square feet and will be leased exclusively to occupants earning no more than 120% of the area median family income for Wayne County ("AMI"), as defined in the 'Income and Rent Limits' documents published by the Michigan State Housing Development Authority ("MSHDA"). Specifically, for the duration of this Plan, approximately 16 of the aforementioned apartment units will be reserved for lease by

occupants earning no more than 80% AMI and approximately 17 of the aforementioned apartment units will be reserved for lease by occupants earning no more than 120% AMI (hereinafter referred to as the "Affordability Commitment"). The Affordability Commitment shall be a binding obligation of the Developer and the Developer's compliance with the Affordability Commitment shall be a condition to the reimbursement of eligible activities contemplated by this Plan, as further described in the Reimbursement Agreement to be executed by the DBRA and the Developer after approval of this Plan (the "Reimbursement Agreement").

Additional amenities for the Project will include storage and shared laundry facilities. Residents at the Property will enjoy a landscaped park area near the Detroit River, created as part of the land balancing required for the Development, as well as connecting sidewalks planned throughout the Development. Residents of the Property will have access to both at-grade parking and underground parking beneath Buildings #1 and #2.

The owner of the Property is currently paying ad valorum taxes for the Property. The improvements to the Property will be constructed utilizing modular construction technologies. The developer for the Project will be Ginosko Development Company, a Michigan corporation, and 7850-V Limited Dividend Housing Association, LLC, a Michigan limited liability company (collectively the "Developer"). Background information about the Developer is described in Attachment G.

It is currently anticipated that construction of the Project will begin in November 2024 and will be completed 12 months thereafter.

The project description provided herein is a summary of the proposed development at the Property at the time of the adoption of this Plan. The actual development may vary from the project description provided herein (including, without limitation, any references to square footage or number of units), without necessitating an amendment to this Plan, so long as such variations are not material and/or arise as a result of changes in market and/or financing conditions affecting the project and/or are related to the addition or immaterial removal of amenities to the project. Notwithstanding the foregoing, it is expressly understood that in no circumstances shall less than twenty percent (20%) of the apartment units contemplated for the Project be leased to occupants earning no more than 80% AMI and such units shall be evenly distributed throughout the Project. Any material changes, as determined by DBRA in its sole discretion, to the project description are subject to the approval of the DBRA staff and shall be consistent with the overall nature of the proposed development, its proposed public purpose, and the purposes of Act 381.

Attachment C provides a detailed description of the Project and Attachment D includes letters of support for the Project.

#### B. Basis of Eligibility (Section 13 (2)(h) and Section 2 (p))

The Property is considered "eligible property" as defined by Act 381, Section 2(p)(ii) because the Property includes "housing property for which eligible activities are identified under a brownfield plan, including personal property located on the property, to the extent including in the brownfield plan."

#### C. Summary of Eligible Activities and Description of Costs (Section 13 (2)(a),(b))

The "eligible activities" the Developer intends to conduct at the Property pursuant to this Plan are considered "eligible activities" as defined by Section 2 of Act 381, because they include: Housing Development Activities (i.e. reimbursement to Developer to fill financing gap associated with development of housing units priced for Income Qualified Households (as defined by Section 2(z) of Act 381- see Table 2, Attachment E).

A summary of the eligible activities and the estimated cost of each eligible activity intended to be reimbursed with tax increment revenues generated and captured from the Property are shown in the table attached hereto as Attachment E. The eligible activities described in Attachment E are not exhaustive. Subject to the approval of DBRA staff in writing, additional eligible activities may be carried out at the Property, without requiring an amendment to this Plan, so long as such eligible activities are permitted by Act 381 and the costs of such eligible activities do not exceed the total costs stated in Attachment E.

Unless otherwise agreed to in writing by the DBRA, the Project shall commence within eighteen (18) months after the date the governing body approves this Plan and shall be completed within three (3) years after execution of the Reimbursement Agreement (as that term is defined below). Any long-term monitoring or operation and maintenance activities or obligations that may be required will be performed in compliance with the terms of this Plan and any documents prepared pursuant to this Plan.

The Developer desires to be reimbursed for the costs of eligible activities as described herein. Some eligible activities may commence prior to the adoption of this Plan and, to the extent permitted by Act 381, shall be reimbursable pursuant to the Reimbursement Agreement. To the extent permitted by Act 381, tax increment revenue generated by the Property will be captured by the DBRA and used to reimburse the cost of the eligible activities completed on the Property pursuant to the terms of a Reimbursement Agreement to be executed by the DBRA and the Developer after approval of this Plan (the "Reimbursement Agreement"). In the event this Plan contemplates the capture of tax increment revenue derived from "taxes levied for school operating purposes" (as defined by Section 2(ggg) of Act 381 and hereinafter referred to as "School Taxes"), the Developer acknowledges and agrees that DBRA's obligation to reimburse the Developer for the cost of eligible activities with tax increment revenue derived from Local Taxes, or Specific Taxes that are considered Local Taxes, (as these capitalized terms are defined by Act 381) is contingent upon: (i) the Developer receiving at least the initial applicable work plan approvals by MSHDA as may be required pursuant to Act 381, within 270 days after the date this Plan is approved by the governing body or such other date as the DBRA may agree to in writing, or (ii) the Developer providing the DBRA with evidence, satisfactory to DBRA, that the Developer has the financial means to complete the Project without the capture of, and subsequent reimbursement with, the contemplated School Taxes.

The costs listed in Attachment E are estimated costs and may increase or decrease depending on the nature and extent of unknown conditions encountered on the Property. The actual cost of those eligible activities encompassed by this Plan that will qualify for reimbursement from tax increment revenues generated from the Property and captured by the DBRA shall be governed by the terms of the Reimbursement Agreement. No costs of eligible activities will be qualified for reimbursement except to the extent permitted in

accordance with the terms and conditions of the Reimbursement Agreement and Act 381. The Reimbursement Agreement and this Plan will dictate the total cost of eligible activities subject to payment or reimbursement, provided that the total cost of eligible activities subject to payment or reimbursement under the Reimbursement Agreement shall not exceed the estimated costs set forth in Attachment E. As long as the total costs are not exceeded, line-item costs of eligible activities may be adjusted after the date this Plan is approved by the governing body, to the extent the adjustments do not violate the terms of the approved MSHDA work plan and this Plan.

# D. Estimate of Captured Taxable Value and Tax Increment Revenues (Section 13(2)(c)); Impact of Tax Increment Financing on Taxing Jurisdictions (Section 13(2)(g))

This Plan anticipates the capture of tax increment revenues to reimburse the Developer for the costs of eligible activities under this Plan in accordance with the Reimbursement Agreement. Subject to Section 13(b)(16) of Act 381, a table of estimated tax increment revenues to be captured pursuant to this Plan is attached to this Plan in Attachment F (see - Table 3: Total Brownfield Tax Capture). A table of estimated reimbursement to the Developer under this Plan is also attached to this Plan in Attachment F (see - Table 4: Brownfield Plan Reimbursement). The figures included in Attachment F are estimates and are subject to change depending on actual assessed values and changes in annual millage rates.

Tax increments are projected to be captured and applied to (i) the reimbursement of eligible activity costs and payment of DBRA administrative and operating expenses (ii) make deposits into the State Brownfield Redevelopment Fund and (iii) make deposits into the DBRA's Local Brownfield Revolving Fund, as follows:

		Tax Capture for This Plan								
			Total Brownfield							
School Capture	Millage Rate		Capture		<u>Reimburse</u>		Authority		State BRF	<u>LBRF</u>
School Operating Tax	17.0430	\$	2,162,702	\$	1,601,192	\$	-			\$ 561,510
State Education Tax (SET)	6.0000	\$	662,541	\$	281,850	\$	-	\$	281,850	\$ 98,840
School Total	23.0430	\$	2,825,243	\$	1,883,043	\$	-	\$	281,850	\$ 660,350
Local Capture	Millage Rate									
WAYNE COUNTY	0.9829	\$	120,511	\$	70,747	\$	28,184			\$ 21,580
W C JAILS	0.9358	\$	114,736	\$	67 <i>,</i> 357	\$	26,834			\$ 20,546
W C PARKS	0.2442	\$	29,941	\$	17,577	\$	7,002			\$ 5,361
W C HCMA	0.2070	\$	25,380	\$	14,899	\$	5,936			\$ 4,545
W C RESA	0.0956	\$	11,721	\$	6,881	\$	2,741			\$ 2,099
W C RESA SP ED	3.3443	\$	410,036	\$	240,715	\$	95,897			\$ 73,424
W C COMM COLLEGE	3.2202	\$	394,820	\$	231,783	\$	92,338			\$ 70,700
GENERAL CITY	19.9520	\$	2,446,263	\$	1,436,099	\$	572,117			\$ 438,048
LIBRARY	4.6307	\$	567,758	\$	333,307	\$	132,784			\$ 101,667
W COUNTY TAX	5.6099	\$	687,815	\$	403,788	\$	160,862			\$ 123,166
WC RESA ENH	1.9876	\$	243,695	\$	143,063	\$	56,994			\$ 43,638
Captured Total	41.2102	\$	5,052,676	\$	2,966,215	\$	1,181,688	\$	-	\$ 904,774
Total Captured Above	64.2532	\$	7,877,919	\$	4,849,258	\$	1,181,688	\$	281,850	\$ 1,565,123

In addition, the following taxes are projected to be generated but shall not be captured during the life of the Plan.

		In	crement Not
Millages Not Captured	Millage Rate		Captured
W C ZOO	0.0992	\$	12,177
W C DIA	0.1986	\$	24,378
SCHOOL DEBT	13.0000	\$	1,595,769
DEBT SERVICE	8.0000	\$	982,011
Total Above	21.2978	\$	2,614,335

#### E. Plan of Financing (Section 13(2)(d)); Maximum Amount of Note or Bond Indebtedness (Section 13(2)(e))

The eligible activities are to be financed solely by the Developer. The DBRA will reimburse the Developer for the cost of approved eligible activities, but only from tax increment revenues generated and captured from the Property. No advances have been or shall be made by the City or the DBRA for the costs of eligible activities under this Plan.

All reimbursements authorized under this Plan shall be governed by the Reimbursement Agreement. The inclusion of eligible activities and estimates of costs to be reimbursed in this Plan are intended to authorize the DBRA to fund such reimbursements and does not obligate the DBRA or the City to fund any reimbursement or to enter into the Reimbursement Agreement providing for the reimbursement of any costs for which tax increment revenues may be captured under this Plan, or which are permitted to be reimbursed under this Plan. The amount and source of any tax increment revenues that will be used for purposes authorized by this Plan, and the terms and conditions for such use and upon any reimbursement of the expenses permitted by this Plan, will be provided solely under the Reimbursement Agreement contemplated by this Plan.

Unless agreed upon in writing by the Developer, the DBRA, and the applicable agency/department of the State of Michigan, the DBRA shall not incur any note or bonded indebtedness to finance the purposes of this Plan.

Notwithstanding anything to the contrary contained herein, reimbursements to the Developer under the Reimbursement Agreement shall not exceed Four Million Eight Hundred Forty Nine Thousand Two Hundred Fifty-Eight and 00/100 Dollars (\$4,849,258.00), as described in Attachment E to this Plan.

The Developer acknowledges and agrees that any eligible activities funded by a grant or loan that is forgiven, or for which the Developer receives a credit for, shall be ineligible for reimbursement under this Plan and shall not be included in any reimbursement requests to DBRA by or on behalf of the Developer. However, any loans that fund eligible activities contemplated by this Plan that the Developer is required to unconditionally repay shall be eligible for reimbursement under this Plan, subject to the Reimbursement Agreement.

It is expressly understood that the reimbursement to the Developer contemplated by this Plan is conditioned upon the Developer's compliance with the terms of this Plan and the Reimbursement Agreement, including but not limited to, compliance with any and all requirements related to the Affordability Commitment contemplated therein.

# **F.** Beginning Date of Capture and Duration of Tax Increment Revenues (Section 13(2)(f)); Abolishment or Termination of Plan

Subject to Section 13b(16) of Act 381, the beginning date and duration of capture of tax increment revenues for the Property shall occur in accordance with the tax increment financing (TIF) table described in Attachment F, unless otherwise requested in advance by the Developer in writing to the DBRA. In no event, however, shall this Plan extend beyond the maximum term allowed by Section 13(b)(16) of Act 381 for the duration of this Plan.

In no event shall the duration of this Plan exceed thirty-five (35) years following the date of the governing body's resolution approving this Plan, nor shall the duration of the tax capture exceed the lesser of the period authorized under subsection (5) of Section 13 of Act 381 or 30 years. Further, in no event shall the beginning date of the capture of tax increment revenues be later than five (5) years after the date of the governing body's resolution approving this Plan or such other date authorized by Act 381. The base year and beginning date of the capture of tax increment revenues shall be the 2026 tax year (commencing with the winter property taxes).

Furthermore, this Plan, or any subsequent amendment thereto, may be abolished or terminated in accordance with Section 14(8) of Act 381 in the event of any of the following:

a. The governing body may abolish this Plan (or any subsequent amendment thereto) when it finds that the purposes for which this Plan was established have been accomplished.

b. The governing body may terminate this Plan (or any subsequent amendment thereto) if the project for which eligible activities were identified in this Plan (or any subsequent amendment thereto) fails to occur with respect to the eligible property for at least two (2) years following the date of the governing body's resolution approving this Plan (or any subsequent amendment thereto), provided that the governing body first does both of the following: (i) gives 30 days' written notice to the Developer at its last known address by certified mail or other method that documents proof of delivery attempted; and (ii) provides the Developer with an opportunity to be heard at a public meeting.

Notwithstanding anything in this subsection to the contrary, this Plan (or any subsequent amendment thereto) shall not be abolished or terminated until the principal and interest on bonds, if any, issued under Section 17 of Act 381 and all other obligations to which the tax increment revenues are pledged have been paid or funds sufficient to make the payment have been identified or segregated.

#### G. Effective Date of Inclusion in Brownfield Plan

The Property will become a part of this Plan on the date this Plan is approved by the governing body.

#### H. Displacement/Relocation of Individuals on Eligible Property (Section 13(2)(i-l))

There are no persons or businesses residing on the Property and no occupied residences or businesses will be acquired or cleared during the Project, therefore there will be no displacement or relocation of persons or businesses under this Plan.

#### I. Local Brownfield Revolving Fund ("LBRF") (Section 8; Section 13(2)(m))

The DBRA has established a Local Brownfield Revolving Fund (LBRF). The LBRF will consist of all tax increment revenues authorized to be captured and deposited in the LBRF, as specified in Section 13(5) of Act 381, under this Plan and any other plan of the DBRA. It may also include funds appropriated or otherwise made available from public or private sources.

The estimated amount of tax increment revenue authorized for capture and deposit in the LBRF is provided in Attachment F (see - Table 4). All funds, if any, deposited in the LBRF shall be used in accordance with Section 8 of Act 381.

#### J. State Brownfield Redevelopment Fund (Section 8a; Section 13(2)(m))

The DBRA shall pay to the Department of Treasury at least once annually an amount equal to 50% of the taxes levied under the state education tax, 1993 PA 331, MCL 211.901 to 211.906, that are captured under this Plan for up to the first twenty-five (25) years of the duration of capture of tax increment revenues for each eligible property included in this Plan. If the DBRA pays an amount equal to 50% of the taxes levied under the state education tax, 1993 PA 331, MCL 211.901 to 211.906, on a parcel of eligible property to the Department of Treasury under Section 13b(14) of Act 381, the percentage of local taxes levied on that parcel and used to reimburse eligible activities for the Project under this Plan shall not exceed the percentage of local taxes levied on that parcel that would have been used to reimburse eligible activities for the Project under this Plan if 50% of the taxes levied under the state education tax, 1993 PA 331, MCL 211.901 to 211.906, on that parcel were not paid to the Department of Treasury under Section 13b(14) of Act 381.

#### K. Developer's Obligations, Representations and Warrants (Section 13(2)(m))

The Developer shall comply with all applicable laws, ordinances, executive orders, or other regulations imposed by the City or any other properly constituted governmental authority with respect to the Property and shall use the Property in accordance with this Plan.

The Developer, at its sole cost and expense, shall be solely responsible for and shall fully comply with all applicable federal, state, and local relocation requirements in implementing this Plan.

The Developer represents and warrants that a Phase I Environmental Site Assessment ("ESA"), a Phase II ESA, a baseline environmental assessment, and due care plan, pursuant to Part 201 of Michigan's Natural Resources and Environmental Protection Act (MCL 324.20101 *et seq.*) (collectively, the "Environmental Documents"), have been performed on the Property. Attached hereto as Attachment H is the City of Detroit's Buildings, Safety Engineering, and Environmental Department's ("BSEED") acknowledgement of its receipt of the Environmental Documents.

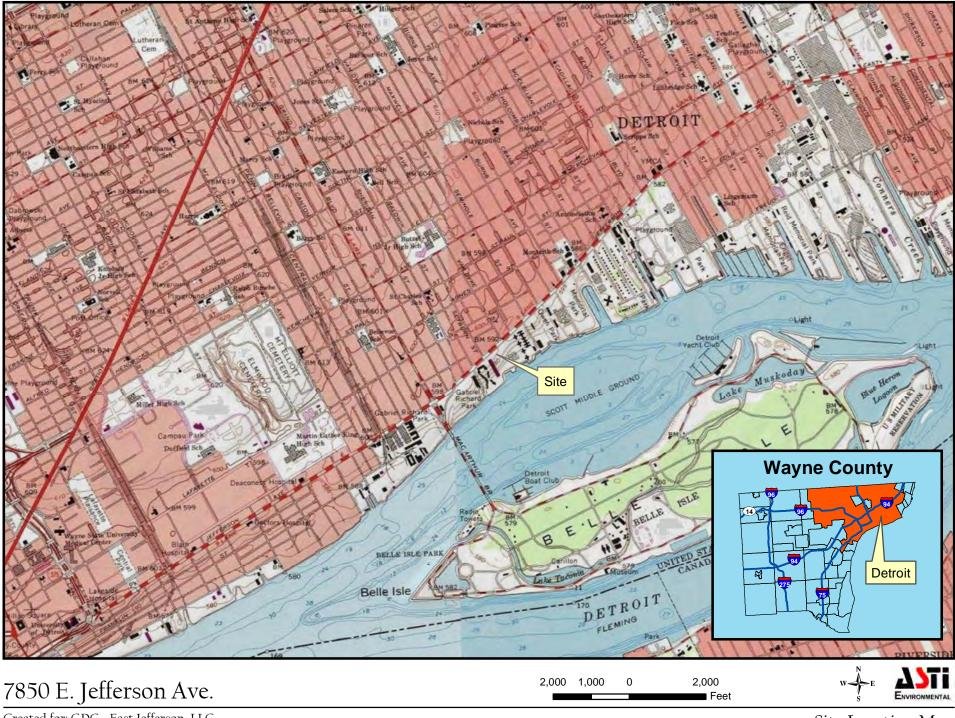
The Developer further represents and warrants that the Project does not and will not include a City of Detroit Land Bank Authority, Wayne County Land Bank Authority or State of Michigan Land Bank financing component. No abatements of ad valorum taxes will be pursued for the Property.

Except as otherwise agreed to by the DBRA, any breach of a representation or warranty contained in this Plan shall render the Plan invalid, subject to the Developer's reasonable opportunity to cure as described in the Reimbursement Agreement.

**III. ATTACHMENTS** 

#### ATTACHMENT A

**Property Maps** 



Created for: GDC - East Jefferson, LLC Created by: RMH, October 19, 2023, ASTI Project 9-10105

Site Location Map





Detroit, MI



7850 E. Jefferson Ave. Created for: GDC East Jefferson, LLC ASTI Project 9-10105, MPM/JRN, October 27, 2023

Site Features Map

#### ATTACHMENT B

#### **Legal Description**

Units 151 of 7850 East Jefferson Condominium, according to the Master Deed as recorded at Liber 56967, Page 300, Wayne County Records and any amendments thereto and designated as Wayne County Subdivision Plan No. 1177, together with an undivided percentage interest in general common elements and an undivided interest in limited common elements as set forth in the above Master Deed, and as described in Act 59 of the Public Acts of 1978, as amended.

Including the rights and obligations set forth in the Master Deed of 7850 East Jefferson Condominium in the following description:

Part of Private Claim 100 in the City of Detroit, Wayne County Michigan, lying between E. Jefferson Avenue and the Detroit River, being all of Lots 1 and 2 of Commissioner's Subdivision of part of the Van Dyke Estate and Farm as recorded in Liber 4 of Plats, Page 98, Wayne County Records and the land extended to the Detroit River thereof, being more particularly described as follows:

Beginning at the intersection of the Westerly line of Private Claim 100 and the Southerly Right of Way Line of E. Jefferson Avenue (120 feet wide), also being the Northwest Corner of said Lot 1; thence along said Southerly Right of Way Line of E. Jefferson Avenue, North 47 degrees 59 minutes 40 seconds East, 200.00 feet to the Northeast Corner of said Lot 2; thence along the Easterly line of said Lot 2, south 28 degrees 50 minutes 27 seconds East, 631.03 feet to a traverse point "A", said point being the North 28 degrees 50 minutes 27 seconds West, 12 feet from the edge of the Detroit River; thence the following two courses along an intermediate traverse line along the Detroit River: (1) South 58 degrees 33 minutes 43 seconds West, 165.18 feet, and (2) South 42 degrees 15 minutes 32 seconds West, 35.62 feet to traverse point "B", said point being on the Westerly line of said Private Claim 100, also, said point being North 28 degrees 27 minutes 55 seconds West, 88 feet from the edge of the Detroit River; thence continuing along said Westerly line of Private Claim 100, North 28 degrees 27 minutes 55 seconds West, 604.51 feet to the point of beginning and containing 2.8 acres.

<b>7850 E JEFFERSON UNIT 151</b> 48214	(Property Address)					
Parcel Number: 17000017.151						
PRIVAL	Property Owner: GDC EAST JEFFERSON LLC					
	Summary Information <ul> <li>Assessed Value: \$4,800   Taxable Value: \$4,800</li> </ul>	> Property Tax information found				
Item 1 of 1 1 Image / 0 Sketches						

#### Owner and Taxpayer Information

 Owner
 GDC EAST JEFFERSON LLC
 Taxpayer
 SEE OWNER INFORMATION

 41800 W 11 MILE RD SUITE 209
 NOVI, MI 48375
 NOVI, MI 48375

#### General Information for Tax Year 2023

Property Class	407 RESIDENTIAL CONDOMINIUMS	Unit	01 CITY OF DETROIT
School District	DETROIT CITY SCHOOL DISTRICT	Assessed Value	\$4,800
WARD#	17	Taxable Value	\$4,800
COUNCIL#	5	State Equalized Value	\$4,800
PP CODE#	Not Available	Date of Last Name Change	12/21/2021
RELATED #	Not Available	Notes	Not Available
Historical District	Not Available	Census Block Group	Not Available
HOPE#	Not Available	Exemption	No Data to Display

#### **Principal Residence Exemption Information**

Homestead Date No Data to Display		
Principal Residence Exemption	June 1st	Final
2023	0.0000 %	0.0000 %

#### Land Information

Zoning Code	R6		Total Acres		0.000			
Land Value	\$9,6	\$9,600 Land Improvements		\$0				
Renaissance Zone	No		Renaissance Zone Ex	piration	No Data to Display	/		
			Date					
ECF Neighborhood		Available	Mortgage Code		No Data to Display	/		
Lot Dimensions/Com	ments Not	Available	Neighborhood Enter	prise	No			
			Zone					
Lot(s)			Fronta	ge				Depth
No lots found.								
			Total Frontage: 0.00	ft			Average Depth	: 0.00 ft
Legal Description								
s JEFFERSON UNIT 15 12/21/2021 FROM 170 Sale History		NTY CONDO PLAN	I NO 1177 "7850 EAST JEFFERSC	DN" RECO	RDED L56967 P300,	W C R 16036 SQ	FT 1.00% SPLIT ON	
Sale Date	Sale Pric	e Instrument	Grantor	Grantee		Terms of Sale	Liber/Pa	ige
No sales history foun	d.		- · · ·				I	

\*\*Disclaimer: BS&A Software provides BS&A Online as a way for municipalities to display information online and is not responsible for the content or accuracy of the data herein. This data is provided for reference only and WITHOUT WARRANTY of any kind, expressed or inferred. Please contact your local municipality if you believe there are errors in the data.

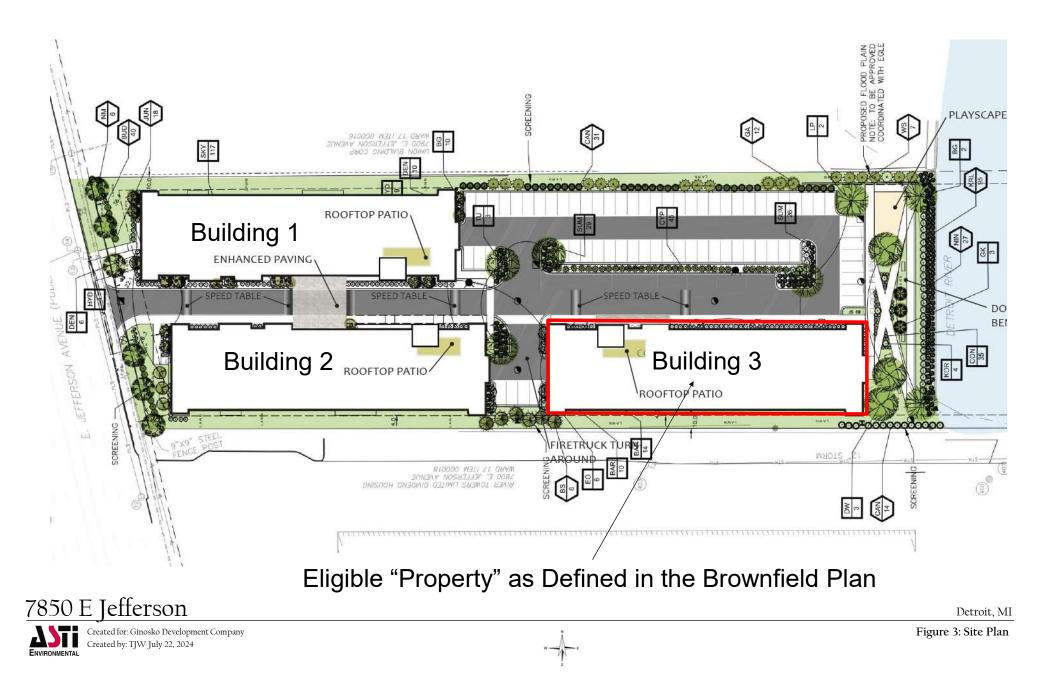
### ATTACHMENT C

### **Project Description**

#### CITY OF DETROIT 7850 EAST JEFFERSON PROJECT

#### Project Summary

Project Name:	7850 East Jefferson Building #3				
Project Location:	7850 East Jefferson Avenue				
Project Applicant:	Ginosko Development Company and 7850-V Limited Dividend Housing Association, LLC (collectively the "Developer")				
Eligibility:	Housing Development				
Project Description:	The proposed future use of the Property is attainable housing serving 80% to 120% AMI. Upon completion, the project will include a total of 33 two-bedroom apartments in Building #3. Each unit will be approximately 1,200 usable square feet.				
	Additional amenities will include resident storage and shared laundry facilities. Residents will enjoy a landscaped park area near the Detroit River, created as part of the land balancing required for the project, as well as connecting sidewalks planned throughout the larger community. Residents will have access to both at-grade parking and underground parking beneath Buildings #1 and #2.				
	Estimated full-time equivalent jobs created: 3.				
Estimated Total Investment:	\$9.3 million (Building #3 Only)				
Initial Taxable Value	\$4,800 (Building #3 Only)				
Estimated Future Taxable Value:	\$2,580,000 (Building #3 only)				
Incentives Requested					
Eligible Activities:	Housing Development Activities, limited to financing gap.				
	The Developer is requesting capture of incremental taxes for reimbursement of certain housing development activities (i.e. a financing gap) under Act 381 for a period of 25 years in the amount of \$4,849,258, not including contingency, based on an estimated project rent loss of \$12,301,650.				
Reimbursement Period	25 Years				



# DESIGN UPDATES | VIEW FROM SIDEWALK





# DESIGN UPDATES | CLOSE-UP FROM JEFFERSON





# DESIGN UPDATES | RIVERFRONT PARK





#### ATTACHMENT D

**Letters of Support** 



PLANNING AND DEVELOPMENT DEPARTMENT Coleman A. Young Municipal Center 2 Woodward Avenue, Suite 808 Detroit, Michigan 48226 Phone 313•224•1339 www.detroitmi.gov

August 20, 2024

Ms. Jennifer Kanalos Authorized Agent Detroit Brownfield Redevelopment Authority 500 Griswold, Suite 2200 Detroit, Michigan 48226

#### RE: 7850 E. Jefferson Brownfield Redevelopment Plan

Dear Ms. Kanalos,

The Detroit Brownfield Redevelopment Authority (DBRA) has received the 7850 E. Jefferson Brownfield Redevelopment Plan (the "Plan") for consideration.

GDC East Jefferson, LLC is the project developer ("Developer"). The property in the Plan consists of one (1) parcel, 7850 E. Jefferson Avenue, located on the south side of E Jefferson Avenue between Seyburn Street and Van Dyke, bounded by East Jefferson Avenue to the north, the UAW Solidarity House to the east, the Detroit River to the south, and River Tower Senior Apartments to the west on the East Riverfront of Detroit.

The overall project consists of the phased construction of three new construction, midrise residential buildings with a total of approximately 225 new residential units with rental rates between 60-120% AMI. Building 3, the phase of the development seeking Brownfield TIF, will include approximately 33 rental units with 1,200 usable square feet with rental rates between 80-120% AMI. All phases will include interior resident amenity spaces, new greenspace along the east riverfront, as well as onsite parking.

The project will redevelop an underutilized and vacant property to provide new residential units along the east riverfront. Total investment is estimated at \$54 million.

The review for this brownfield plan is complete and all comments have been forwarded to the developer. No adverse comments were received. The Planning and Development Department recommends approval of the brownfield plan as submitted.

Sincerely,

Russell Baltimore Assistant Director Design Planning and Development Department

c: B. Vosburg C. Capler



Coleman A. Young Municipal Center 2 Woodward Avenue. Suite 908 Detroit, Michigan 48226 Phone: 313.224.6380 Fax: 313.224.1629 www.detroitmi.gov

#### March 20, 2023

Amy Hovey, Executive Director Michigan State Housing Development Authority 735 E. Michigan Avenue Lansing, MI 48912

#### **RE:** 7850 East Jefferson Apartments Phase V

Dear Amy Hovey:

In the fall of 2015, the City of Detroit released the Targeted Multifamily Housing Area Map that serves as the City's neighborhood revitalization plan (the "Plan"). The Plan calls for the development of high quality, affordable housing in strategic neighborhoods through transformative developments, preservation of existing affordable housing, and development of permanent supportive housing to end homelessness.

The City of Detroit recognizes that economically sustainable urban neighborhoods are often built around a commercial main street and that the best main streets are walkable areas that include a mix of building uses and a healthy mix of housing options. Each strategic area includes an existing, historic commercial corridor as well as new and ongoing economic development activities. Specific goals of the plan include:

- Focus the City's housing development strategy in specified areas to leverage concentrated economic development
- Build upon existing commercial corridors and the many areas of strength that already exist in the City
- Reinvest in historic commercial corridors, which are critical to the future economic stability of the City
- Support and encourage the development of aesthetically pleasing multifamily affordable housing to ensure adequate housing for people of all income levels in Detroit's growing neighborhood

The City will prioritize projects that align with these goals and has shared the plan and vision for future development with housing developers interested in pursuing projects within the City's limits. Neighborhood-level planning studies for each strategic area will also provide a framework for sound urban design principles and neighborhood development strategies that align with the Plan and advance the City's efforts to produce equitable, sustainable, resilient and healthy communities.

#### **Project's Alignment with City Goals**

7850 East Jefferson Apartments Phase V is located in a Targeted Multifamily Housing Area and the project is in line with the City's efforts in providing affordable housing opportunities in areas experiencing rapidly rising rents. With the addition of approximately <u>33</u> affordable units for households earning **120% AMI** or less of the Detroit Metropolitan Statistical Area Median Income, the City believes that the 7850 East Jefferson Apartments Phase V meets that criteria.

The Housing & Revitalization Department furthermore supports the approval of an NEZ certificate to assist with project feasibility, and is working with the Developer to adopt a new NEZ district covering the subject property to benefit the construction of these missing middle housing units.

We believe that the 7850 East Jefferson Apartments Phase V will further promote the ongoing redevelopment in the **Gold Coast** neighborhood. The Housing and Revitalization Department is working closely with **Ginosko Development Company** to ensure this project supports the City's efforts to develop affordable housing, and to promote a more equitable landscape for new developments. Please contact me with any questions.

Sincerely,

DocuSigned by: KAGR/h -A1E218A0ECAA417...

Kelly R Vickers

Chief Development & Investment Officer

cc: Kathy Evans



231 E. Grand Boulevard Detroit, MI 48207-3739 P.O. Box 141240 Detroit, MI 48214-6240 www.messiahhousing.org

August 30, 2024

Detroit Brownfield Redevelopment Authority (DBRA) 500 Griswold Suite 2200 Detroit, Michigan 48226

RE: Community Letter of Support – 7850 E. Jefferson Phase V

Dear DBRA board,

On behalf of Church of the Messiah Housing Corporation (CMHC), I am writing this community letter of support for Ginosko Development Company's submission for the Brownfield Redevelopment Tax Increment Financing (TIF) for the proposed affordable and workforce housing development at 7850 E. Jefferson, Detroit, MI 48214. This development will fill in one of the last remaining vacant parcels on the Detroit Riverfront and remediate an environmentally hazardous site along the river. In addition, this project will help bolster the supply of affordable housing in Detroit by creating new housing units, including units that address the Missing Middle housing crisis.

CMHC develops and operates affordable housing for low-income families in the Greater Villages neighborhoods where the 7850 E. Jefferson Phase V would be developed. CMHC believes that affordable and workforce housing will provide much needed housing options for working households, help Detroit retain a vital workforce, and reduce the environmental impacts of people needing to make longer commutes for employment.

Tax Increment Financing is essential to the project's success, and we highly recommend approval of Ginosko's submission.

Sincerely,

uhand al Cannon &

Richard A Cannon, Jr. Executive Director rcannon@messiahhousing.org

Jefferson East, Inc.

September 4th, 2024

Detroit Brownfield Redevelopment Authority (DBRA) 500 Griswold Suite 2200 Detroit, Michigan 48226

RE: Community Letter of Support – 7850 E. Jefferson Phase V

Dear DBRA board,

On behalf of Jefferson East, Inc. (JEI) I am writing this community letter of support for Ginosko Development Company's submission for the Brownfield Redevelopment Tax Increment Financing (TIF), related to the proposed affordable and workforce housing development at 7850 E. Jefferson. This development will fill in one of the last remaining vacant parcels on the Detroit Riverfront and remediate an environmentally hazardous site along the river. In addition, this project will help bolster the supply of affordable housing in Detroit by creating new housing units, including units that address the Missing Middle housing crisis.

As both a developer of affordable multi-family units and a provider of housing support services, JEI has witnessed first hand the intense need for quality affordable and middle income rentals in the city of Detroit and the east Jefferson corridor.

Tax Increment Financing is essential to the project's success, and we highly recommend approval of Ginosko's submission. Please feel free to contact me at 313-549-5780 or jelling@jeffersoneast.org with any questions.

Sincerely,

Posh R Elling

Joshua R. Elling CEO

### **Develop Detroit**

August 30, 2024

Detroit Brownfield Redevelopment Authority (DBRA) 500 Griswold Suite 2200 Detroit, Michigan 48226

RE: Community Letter of Support – 7850 E. Jefferson Phase V

Dear DBRA board,

On behalf of Develop Detroit, I am writing this community letter of support for Ginosko Development Company's submission for the Brownfield Redevelopment Tax Increment Financing (TIF), related to the proposed affordable and workforce housing development at 7850 E. Jefferson. This development will fill in one of the last remaining vacant parcels on the Detroit Riverfront and remediate an environmentally hazardous site along the river. In addition, this project will help bolster the supply of affordable housing in Detroit by creating new housing units, including units that address the Missing Middle housing crisis.

Tax Increment Financing is essential to the project's success, and we highly recommend approval of Ginosko's submission.

Sincerely,

Cinz P. Wie .

Craig P. Willian Chief Investment Officer



1301 East Jefferson Avenue Detroit, Michigan 48207 313.877.8000

August 21, 2024

Detroit Brownfield Redevelopment Authority (DBRA) 500 Griswold Suite 2200 Detroit, Michigan 48226

RE: Community Letter of Support – 7850 E. Jefferson Phase V

Dear DBRA board,

On behalf of the Detroit Housing, I am writing this community letter of support for Ginosko Development Company's submission for the Brownfield Redevelopment Tax Increment Financing (TIF), related to the proposed affordable and workforce housing development at 7850 E. Jefferson. This development will fill in one of the last remaining vacant parcels on the Detroit Riverfront and remediate an environmentally hazardous site along the river.

In addition, this project will help bolster the supply of affordable housing in Detroit by creating new housing units, including units that address the Missing Middle housing crisis. Tax Increment Financing (TIF) is essential to the project's success, and we highly recommend approval of Ginosko's submission.

Sincerely,

Signed by:

Arthur Jemison Executive Director

# **LISC DETROIT**

August 31, 2024

Ginosko Development Company Attn: Amin Irving

Re: 7850 Phase V

Dear Mr. Irving,

Thank you for your interest in Detroit Local Initiatives Support Corporation (LISC) on the 7850 Phase V Multi-Family project located at 7850 E. Jefferson in Detroit's Islandview/Greater Villages neighborhood. LISC supports the project and understands the development consists of 33 residential units, with 100% designated as affordable. The affordable unit mix includes 17 units at 80% AMI and 16 units at 120% AMI. LISC recognizes the importance of development that provides decent affordable housing in Detroit's neighborhoods.

LISC supports the development of Detroit's neighborhoods and looks forward to participating in bringing your project to fruition. If I can provide you with any additional information to supplement this letter or if you have any question on available LISC loan product (s), please feel free to contact me at 313.265.2890 or 313.673.9787.

Best,

Brandon Tvory

Brandon Ivory Program Officer Maxey Real Estate Investments LLC 10860 E Outer Drive Detroit MI 48224 313-909-4601 maxeyrealestate@gmail.com

9/1/24

Detroit Brownfield Redevelopment Authority (DBRA) 500 Griswold Suite 2200 Detroit, Michigan 48226

RE: Community Letter of Support – 7850 E. Jefferson Phase V

Dear DBRA board,

On behalf of Maxey Real Estate Investments, I am writing this community letter of support for Ginosko Development Company's submission for the Brownfield Redevelopment Tax Increment Financing (TIF), related to the proposed affordable and workforce housing development at 7850 E. Jefferson. This development will fill in one of the last remaining vacant parcels on the Detroit Riverfront and remediate an environmentally hazardous site along the river. In addition, this project will help bolster the supply of affordable housing in Detroit by creating new housing units, including units that address the Missing Middle housing crisis.

Tax Increment Financing is essential to the project's success, and we highly recommend approval of Ginosko's submission.

Sincerely, Docusigned by:

Jonae Maxey

Jonae Maxey, President Maxey Real Estate Investments Docusign Envelope ID: 1A4E117B-2065-4265-8F4C-9A11E9D7D077

# ATTACHMENT E

Estimated Cost of Eligible Activities Table

Eligible Activities and	Costs	
EGLE Eligible Activities Costs		Completion
Environmental Eligible Activities	Cost	Season/Year
Department-Specific Activities		
Pre-Approved Activities	\$-	
Response Activities	\$-	
Due Care Activities	\$-	
Additional Response Activities	\$-	
Subtotal Environmental Eligible Activities	\$ -	
Contingency (15%) not including Pre-Approved Activities	\$-	
Brownfield Plan and/or Work Plan Preparation	\$-	
Brownfield Plan and/or Work Plan Implementation	\$-	
Environmental Eligible Activities Total	\$ -	

Table 1Eligible Activities and Costs

MSF Eligible Activities Costs			
Non-Environmental Eligible Activities	Co	st	Completion Season/Year
Demolition	\$	-	
Construction Related Activities	\$	-	
Infrastructure Improvements	\$	-	
Site Preparation	\$	-	
Subtotal Non-Environmental Eligible Activities	\$	-	
Contingency (15%)	\$	-	
Brownfield Plan and/or Work Plan Preparation	\$	-	
Brownfield Plan and/or Work Plan Implementation	\$	-	
Non-Environmental Eligible Activities Total	\$	-	

MSHDA Eligible Activities Costs	
Non-Environmental Eligible Activities	Cost
Financing Gap (Project Rent Loss) *	\$ 4,849,258
Subtotal Non-Environmental Eligible Activities	\$ 4,849,258
Contingency (15%)	\$ -
Brownfield Plan and/or Work Plan Preparation	\$ -
Brownfield Plan and/or Work Plan Implementation	\$ -
Non-Environmental Eligible Activities Total	\$ 4,849,258

Completion
Season/Year
2026 Fall

Total Eligible Activities Costs for Developer	Ś	4,849,258
Total Ligible Activities Costs for Developer	, Ç	4,049,230

Other Costs	
DBRA Administrative Costs	\$ 1,181,688
Local Brownfield Revolving Fund	\$ 1,565,123
State Brownfield Fund	\$ 281,850
Total Estimated Cost to be Funded Through TIF	\$ 7,877,920

\* Note: Although the project has eligible activities of \$12,301,650 in Project Rent Loss, this Plan is only requesting \$4,849,258 in TIF Reimbursement, which is the maximum amount of TIF projected to be captured over 25 years

#### 7850 E Jefferson Building #3

#### Table 2 Housing TIF Eligible Activities

Housing TIF Duration (Years)	25
Housing TIF Type	New Construction

			Α			В	С	D	E	F	G	н	I I
									=(C - D)	=(B - E)	=(F x A x 12)	=(G x TIF Duration)	=(H / A)
Structure	Unit	Unit	Number	Parking	Structure	MSHDA Wayne Co.	Total Allowable	Utility + Parking	Maximum	Project Monthly	Annual	Project Rent	Per
Туре	Туре	AMI	of Units	Allowance	Description	Control Rent	Housing Costs	Allowance	Allowable Rent	Rent Loss Per Unit	Rent Loss	Loss Cap	Unit
#1	2 Bed	80%	17	\$0	Low Rise Apartment (Less than 5 Stories)	\$3,228	\$1,728	\$162	\$1,566	\$1,662	\$338,946	\$8,473,650	\$498,450
#1	2 Bed	120%	16	\$0	Low Rise Apartment (Less than 5 Stories)	\$3,228	\$2,592	\$162	\$2,430	\$798	\$153,120	\$3,828,000	\$239,250
								•					
Total			33								\$492,066	\$12,301,650	\$372,777

\$12,301,650	\$372,777

#### Housing TIF Eligible Activities

Financial Gap (Project Rent Loss)	\$12,301,650	Reimbursable
Infrastructure & Safety Improvements	\$0	Reimbursable
Demolition	\$0	Reimbursable
Renovation		Non-Reimbursable
Temporary Household Relocation		Non-Reimbursable
Acquisition Costs of Residential Rental Properties		Non-Reimbursable
TOTAL	\$12,301,650	ĺ

### ATTACHMENT F

**TIF** Tables

# **Captured Taxable Value and Tax Increment Revenues Estimates**

The initial taxable value will be the taxable value of the Property at the time of Plan approval, as shown by the 2024 assessment role. For the purpose of this Plan the initial taxable value is assumed to be \$4,800, which is the current taxable value of Condominium Unit 151. For illustration purposes only, this Plan uses a projected future taxable value of \$2,580,000, which is the estimated future taxable value of the Property at the time of the next assessment roll after project completion. The captured taxable value will be the difference between the initial taxable value and the actual taxable value for each year for which this Plan is in effect.

A table of the total estimated tax increment revenues to be captured for the entire project is attached to this Plan. Tax capture required for reimbursement of Eligible Activities as described in this Plan is estimated at 25 years from the first year of capture, using both Local Taxes and School Taxes. Conservative assumptions were included in the captured taxable value and tax rates. These assumptions are used for illustrative purposes only and are not intended to limit reimbursement of the actual annual tax capture amount. In the event that the actual incremental tax capture is greater than the amount illustrated in the attached tables, the Project will be eligible for reimbursement of the Eligible Activities described in this Plan up to the actual incremental tax capture after contributions to the DBRA administrative fee, and will not be limited to the amount illustrated for reimbursement in this Plan. The following assumptions were used to develop the attached tables.

- 1. The capture of both Local Taxes and School Taxes are included in calculating recapture.
- 2. Annual appreciation in taxable value is assumed at 3%.
- 3. Tax capture is limited to Building #3 of the Project.
- 4. Capture is assumed to start the year after completion of Building #3, estimated at 2026.

# Table 3 - Total Brownfield Tax Capture

				3.00% Es	timated Taxable Val	ue (TV) Increa	se Rate																		
		Plan Yea	r	1	2	3		4	5	6		7	8	9		10	11		12	13		14		15	16
		Calendar Yea		2026	2027	2028	20	)29	2030	2031		2032	2033	2034		2035	2036		2037	2038		2039	1	2040	2041
		Base Taxable Value		4,800		4,800		4,800 \$			\$	4,800 \$	4,800 \$		\$	4,800 \$		Ś	4,800 \$		00 Ś	4,800		4,800 \$	4,800
		Estimated New T					•		, ,	,		3,080,827 \$	, ,			3,366,503 \$	,		3,571,523 \$			,		3,902,699 \$	,
Increm	mental Difference	(New TV - Base TV										, , ,	, , ,											3,897,899 \$	
			, т	_,,,	_,	_,,	+ -/-		_, +	_,,	•	-,+	-,, +	-,,	•	-,,	-,,	•	-,,	-,,-		-,		.,	.,
School Capture		Millage Rate																							
School Operating Tax		17.0430	\$	43,892 \$	45,211 \$	46,570	\$	47,969 \$	49,411 \$	50,895	\$	52,425 \$	54,000 \$	55,622	\$	57,293 \$	59,015	\$	60,788 \$	62,6	14 \$	64,495	\$	66,432 \$	68,427
State Education Tax (SET)		6.0000	\$	15,452 \$	15,916 \$	16,395	\$	16,888 \$	17,395 \$	17,918	\$	18,456 \$	19,011 \$	19,582	\$	20,170 \$	20,776	\$	21,400 \$	22,0	43 \$	22,705	\$	23,387 \$	24,090
	School Total	23.0430													-								-		
Local Capture		Millage Rate																							
WAYNE COUNTY		0.9829	\$	2,531 \$	2,607 \$	2,686	\$	2,766 \$	2,850 \$	2,935	\$	3,023 \$	3,114 \$	3,208	\$	3,304 \$	3,403	\$	3,506 \$	3,6	11 \$	3,720	\$	3,831 \$	3,946
W C JAILS		0.9358	\$	2,410 \$	2,482 \$	2,557	\$	2,634 \$	2,713 \$	2,795	\$	2,879 \$	2,965 \$	3,054	\$	3,146 \$	3,240	\$	3,338 \$	3,4	38 \$	3,541	\$	3,648 \$	3,757
W C PARKS		0.2442	\$	629 \$	648 \$	667	\$	687 \$	708 \$	729	\$	751 \$	774 \$	797	\$	821 \$	846	\$	871 \$	8	97 \$	924	\$	952 \$	980
W C HCMA		0.2070	\$	533 \$	549 \$	566	\$	583 \$	600 \$	618	\$	637 \$	656 \$	676	\$	696 \$	717	\$	738 \$	7	60 \$	783	\$	807 \$	831
W C RESA		0.0956	\$	246 \$	254 \$	261	\$	269 \$	277 \$	285	\$	294 \$	303 \$	312	\$	321 \$	331	\$	341 \$	3	51 \$	362	\$	373 \$	384
W C RESA SP ED		3.3443	\$	8,613 \$	8,872 \$	9,138	\$	9,413 \$	9,696 \$	9,987	\$	10,287 \$	10,596 \$	10,915	\$	11,243 \$	11,580	\$	11,928 \$	12,2	87 \$	12,656	\$	13,036 \$	13,427
W C COMM COLLEGE		3.2202	\$	8,293 \$	8,542 \$	8,799	\$	9,064 \$	9,336 \$	9,616	\$	9,905 \$	10,203 \$	10,510	\$	10,825 \$	11,151	\$	11,486 \$	11,8	31 \$	12,186	\$	12,552 \$	12,929
GENERAL CITY		19.9520	\$	51,383 \$	52,928 \$	54,518	\$	56,157 \$	57,844 \$	59,583	\$	61,373 \$	63,217 \$	65,116	\$	67,073 \$	69,088	\$	71,163 \$	73,3	01 \$	75,503	\$	77,771 \$	80,107
LIBRARY		4.6307	\$	11,926 \$	12,284 \$	12,653	\$	13,034 \$	13,425 \$	13,829	\$	14,244 \$	14,672 \$	15,113	\$	15,567 \$	16,035	\$	16,516 \$	17,0	13 \$	17,524	\$	18,050 \$	18,592
W COUNTY TAX		5.6099	\$	14,447 \$	14,882 \$	15,329	\$	15,790 \$	16,264 \$	16,753	\$	17,256 \$	17,775 \$	18,309	\$	18,859 \$	19,425	\$	20,009 \$	20,6	10 \$	21,229	\$	21,867 \$	22,524
WC RESA ENH		1.9876	\$	5,119 \$	5,273 \$	5,431	\$	5,594 \$	5,762 \$	5,936	\$	6,114 \$	6,298 \$	6,487	\$	6,682 \$	6,882	\$	7,089 \$	7,3	02 \$	7,522	\$	7,747 \$	7,980
	Local Total	41.2102																							
Non-Capturable Millages		Millage Rate																							
W C ZOO		0.0992	\$	255 \$	263 \$	271	\$	279 \$	288 \$	296	\$	305 \$	314 \$	324	\$	333 \$	343	\$	354 \$	3	64 \$	375	\$	387 \$	398
W C DIA		0.1986	\$	511 \$	527 \$	543	\$	559 \$	576 \$	593	\$	611 \$	629 \$	648	\$	668 \$	688	\$	708 \$	7	30 \$	752	\$	774 \$	797
SCHOOL DEBT		13.0000	\$	33,479 \$	34,486 \$	35,522	\$	36,590 \$	37,689 \$	38,822	\$	39,988 \$	41,190 \$	42,427	\$	43,702 \$	45,015	\$	46,367 \$	47,7	60 \$	49,195	\$	50,673 \$	52,195
DEBT SERVICE		8.0000	\$	20,603 \$	21,222 \$	21,860	\$	22,517 \$	23,193 \$	23,890	\$	24,608 \$	25,348 \$	26,109	\$	26,894 \$	27,702	\$	28,534 \$	29,3	91 \$	30,274	\$	31,183 \$	32,120
Total Non-Cap	turable Taxes	21.2978																							
Total Tax Increment	Revenue (TIR) Av	vailable for Capture	\$	165,474 \$	170,448 \$	175,570	<b>\$</b> 1	180,847 \$	186,281 \$	191,879	\$	197,645 \$	203,583 \$	209,700	\$	216,000 \$	222,489	\$	229,173 \$	236,0	58 \$	243,149	\$	250,453 \$	257,975
Total Tax Inc	rement Revenue	(TIR) Not Available	\$	54,849 \$	56,498 \$	58,196	\$	59,945 \$	61,746 \$	63,601	\$	65,513 \$	67,481 \$	69,509	\$	71,597 \$	73,748	\$	75,963 \$	78,2	45 \$	80,596	\$	83,017 \$	85,510

Non-Capturable Millages	Millage Rate											
W C ZOO	0.0992	\$ 255 \$	263 \$	271 \$	279 \$	288 \$	296 \$	305 \$	314 \$	324 \$	333 \$	343 \$
W C DIA	0.1986	\$ 511 \$	527 \$	543 \$	559 \$	576 \$	593 \$	611 \$	629 \$	648 \$	668 \$	688 \$
SCHOOL DEBT	13.0000	\$ 33,479 \$	34,486 \$	35,522 \$	36,590 \$	37,689 \$	38,822 \$	39,988 \$	41,190 \$	42,427 \$	43,702 \$	45,015 \$
DEBT SERVICE	8.0000	\$ 20,603 \$	21,222 \$	21,860 \$	22,517 \$	23,193 \$	23,890 \$	24,608 \$	25,348 \$	26,109 \$	26,894 \$	27,702 \$

Total Tax Increment Revenue (TIR) Available for Capture \$	165,474 \$	170,448 \$	175,570 \$	180,847 \$	186,281 \$	191,879 \$	197,645 \$	203,583 \$	209,700 \$	216,000 \$	222,489 \$
Total Tax Increment Revenue (TIR) Not Available \$	54,849 \$	56,498 \$	58,196 \$	59,945 \$	61,746 \$	63,601 \$	65,513 \$	67,481 \$	69,509 \$	71,597 \$	73,748 \$

Footnotes: Amounts provided are estimates based on the assumptions used as of the date of this table. Actual tax payments and reimbursement amounts will vary based on assessed value, tax rates and other factors. This table is provided for illustration purposes only.

# 7850 E. Jefferson Building #3 August 8, 2024

# Table 3 - Total Brownfield Tax Capture

		Plan Year	17	18	19	20	21	22	23	24	25	26	27	
		Calendar Year	2042	2043	2044	2045	2046	2047	2048	2049	2050	2051	2052	
		Base Taxable Value	\$ 4,800	C										
		Estimated New TV	\$ 4,140,374	\$ 4,264,585	\$ 4,392,522	\$ 4,524,298	\$ 4,660,027	\$ 4,799,828	\$ 4,943,823	\$ 5,092,137	\$ 5,244,902	\$ 5,402,249	\$ 5,564,31	<u>5</u>
	Incremental Differen	ice (New TV - Base TV)	\$ 4,135,574	\$ 4,259,785	\$ 4,387,722	\$ 4,519,498	\$ 4,655,227	\$ 4,795,028	\$ 4,939,023	\$ 5,087,337	\$ 5,240,102	\$ 5,397,449	\$ 5,559,510	5
School Capture		Millage Rate												

School Total	23.0430											
State Education Tax (SET)	6.0000	\$ 24,813 \$	25,559 \$	26,326 \$	27,117 \$	27,931 \$	28,770 \$	29,634 \$	30,524 \$	31,441 \$	32,385 \$	33,357
School Operating Tax	17.0430	\$ 70,483 \$	72,600 \$	74,780 \$	77,026 \$	79,339 \$	81,722 \$	84,176 \$	86,703 \$	89,307 \$	91,989 \$	94,751

Local Capture		Millage Rate											
WAYNE COUNTY		0.9829	\$ 4,065 \$	4,187 \$	4,313 \$	4,442 \$	4,576 \$	4,713 \$	4,855 \$	5,000 \$	5,150 \$	5,305 \$	5,464
W C JAILS		0.9358	\$ 3,870 \$	3,986 \$	4,106 \$	4,229 \$	4,356 \$	4,487 \$	4,622 \$	4,761 \$	4,904 \$	5,051 \$	5,203
W C PARKS		0.2442	\$ 1,010 \$	1,040 \$	1,071 \$	1,104 \$	1,137 \$	1,171 \$	1,206 \$	1,242 \$	1,280 \$	1,318 \$	1,358
W C HCMA		0.2070	\$ 856 \$	882 \$	908 \$	936 \$	964 \$	993 \$	1,022 \$	1,053 \$	1,085 \$	1,117 \$	1,151
W C RESA		0.0956	\$ 395 \$	407 \$	419 \$	432 \$	445 \$	458 \$	472 \$	486 \$	501 \$	516 \$	531
W C RESA SP ED		3.3443	\$ 13,831 \$	14,246 \$	14,674 \$	15,115 \$	15,568 \$	16,036 \$	16,518 \$	17,014 \$	17,524 \$	18,051 \$	18,593
W C COMM COLLEGE		3.2202	\$ 13,317 \$	13,717 \$	14,129 \$	14,554 \$	14,991 \$	15,441 \$	15,905 \$	16,382 \$	16,874 \$	17,381 \$	17,903
GENERAL CITY		19.9520	\$ 82,513 \$	84,991 \$	87,544 \$	90,173 \$	92,881 \$	95,670 \$	98,543 \$	101,503 \$	104,551 \$	107,690 \$	110,923
LIBRARY		4.6307	\$ 19,151 \$	19,726 \$	20,318 \$	20,928 \$	21,557 \$	22,204 \$	22,871 \$	23,558 \$	24,265 \$	24,994 \$	25,744
W COUNTY TAX		5.6099	\$ 23,200 \$	23,897 \$	24,615 \$	25,354 \$	26,115 \$	26,900 \$	27,707 \$	28,539 \$	29,396 \$	30,279 \$	31,188
WC RESA ENH		1.9876	\$ 8,220 \$	8,467 \$	8,721 \$	8,983 \$	9,253 \$	9,531 \$	9,817 \$	10,112 \$	10,415 \$	10,728 \$	11,050
	Local Total	41.2102											

Non-Capturable Millages	Millage Rate											
W C ZOO	0.0992	\$ 410 \$	423 \$	435 \$	448 \$	462 \$	476 \$	490 \$	505 \$	520 \$	535 \$	552
W C DIA	0.1986	\$ 821 \$	846 \$	871 \$	898 \$	925 \$	952 \$	981 \$	1,010 \$	1,041 \$	1,072 \$	1,104
SCHOOL DEBT	13.0000	\$ 53,762 \$	55,377 \$	57,040 \$	58,753 \$	60,518 \$	62 <i>,</i> 335 \$	64,207 \$	66,135 \$	68,121 \$	70,167 \$	72,274
DEBT SERVICE	8.0000	\$ 33,085 \$	34,078 \$	35,102 \$	36,156 \$	37,242 \$	38,360 \$	39,512 \$	40,699 \$	41,921 \$	43,180 \$	44,476
Total Non-Capturable Taxes	21.2978											

Total Tax Increment Revenue (TIR) Available for Capture	\$	265,724 \$	273,705 \$	281,925 \$	290,392 \$	299,113 \$	308,096 \$	317,348 \$	326,878 \$	336,693 \$	346,803 \$	357,217
Total Tax Increment Revenue (TIR) Not Available	e \$	88,079 \$	90,724 \$	93,449 \$	96,255 \$	99,146 \$	102,124 \$	105,190 \$	108,349 \$	111,603 \$	114,954 \$	118,405

# 7850 E. Jefferson Building #3 August 8, 2024

	28	29		30	TOTAL
	2053	2054		2055	
,800	\$ 4,800	\$ 4,800	\$	4,800	
,316	\$ 5,731,245	\$ 5,903,183	\$	6,080,278	
,516	\$ 5,726,445	\$ 5,898,383	\$	6,075,478	
,751	\$ 97,596	\$ 100,526	\$	103,544	\$ 2,089,598
,357	\$ 34,359	\$ 35,390	\$	36,453	\$ 735,645
					\$ 2,825,243
,464	\$ 5,629	\$ 5,798	\$	5,972	\$ 120,511
,203	\$ 5,359	\$ 5,520	\$	5,685	\$ 114,736
,358	\$ 1,398	\$ 1,440	\$	1,484	\$ 29,941
,151	\$ 1,185	\$ 1,221	\$	1,258	\$ 25,380
531	\$ 547	\$ 564	\$	581	\$ 11,721
,593	\$ 19,151	\$ 19,726	\$	20,318	\$ 410,036
,903	\$ 18,440	\$ 18,994	\$	19,564	\$ 394,820
,923	\$ 114,254	\$ 117,685	\$	121,218	\$ 2,446,263
,744	\$ 26,517	\$ 27,314	\$	28,134	\$ 567,758
,188	\$ 32,125	\$ 33,089	\$	34,083	\$ 687,815
,050	\$ 11,382	\$ 11,724	\$	12,076	\$ 243,695
					\$ 5,052,676
552	\$ 568	\$ 585	\$	603	\$ 12,163
,104	\$ 1,137	\$ 1,171	\$	1,207	\$ 24,350
,274	\$ 74,444	\$ 76,679	\$	78,981	\$ 1,593,897
,476	\$ 45,812	\$ 47,187	\$	48,604	\$ 980,859
					\$ 2,611,268
			_		
,217	\$ 367,942	\$ 378,990	\$	390,369	\$ 7,877,919
				· · ·	 
,405	\$ 121,961	\$ 125,623	\$	129,394	\$ 2,611,268

Table 4 - Brownfield Plan Reimburs	sement						_											Augus	st 8, 20
		De	veloper																
		Ma	aximum		Actual School &														
		Reir	mburse-		Local Taxes	Actual Local-	Total Actual												
		1	ment	Proportionality	Capture	Only Taxes	Capture					Esti	mated Developer I	Reimbursement	\$	4,849,258			
			State	33%	\$ 1,883,043		\$ 1,883,043		Estir	mated Total		Adn	ninistrative Fees		\$	1,181,688			
			Local	67%	\$ 2,966,215	\$-	\$ 2,966,215		Ye	ears of Plan:	30		e Brownfield Rede	velopment Fund	\$				
		т	OTAL		. , ,		,,	<u>l</u>					al Brownfield Revo		Ś	1,565,123			
			EGLE	0%	l \$ -	Ś -	\$ -						otal Capture			7,877,919			
			1SHDA		\$ 4,849,258	\$-	\$ 4,849,258									,- ,			
			1	2	3	4	5	6	7	8	9	10	11	12	13	14	15	16	17
a tal Ctatta In ano mantal Davidance		¢	2026	2027	2028	2029	2030	2031	2032	2033	2034	2035	2036	2037	2038	2039	2040	2041	2042
otal State Incremental Revenue		<del>ک</del>	59,344	÷ ÷,·=·	\$ 62,964	+,	\$ 66,806	φ 00,010 φ	70,881 \$	73,011 \$	75,204 \$	77,464 \$	79,791 \$	82,188 \$	84,657 \$	87,200 \$	89,819 \$	92,517 \$	95,2
tate Brownfield Redevelopment Fund (3 mils of SET)		Ş	7,726 \$	5 7,958	\$ 8,197	\$ 8,444	\$ 8,698	\$ 8,959 \$	9,228 \$	9,505 \$	9,791 \$	10,085 \$	10,388 \$	10,700 \$	11,022 \$	11,353 \$	11,694 \$	12,045 \$	12,
tate TIR Available for Reimbursement		Ş	51,618 \$	5 53,169	\$ 54,767	\$ 56,413	\$ 58,108	\$ 59,854 \$	61,653 \$	63,505 \$	65,413 \$	67,379 \$	69,403 \$	71,488 \$	73,635 \$	75,847 \$	78,126 \$	80,472 \$	82
otal Local Incremental Revenue		\$	106,130	\$ 109,320	\$ 112,606	\$ 115,990	\$ 119,476	\$ 123,066 \$	126,764 \$	130,573 \$	134,496 \$	138,536 \$	142.698 \$	146,985 \$	151.401 \$	155.949 \$	160,633 \$	165,458 \$	170,4
RA Administrative Fee	15.0%	Ś	24,821	,	\$ 26,336	. ,	. ,	\$ 28,782 \$	29,647 \$	30,537 \$	31,455 \$	32,400 \$	33,373 \$	34,376 \$	35,409 \$	36,472 \$	37,568 \$	38,696 \$	39,
ocal TIR Available for Reimbursement		\$	81,309			1 C C C C C C C C C C C C C C C C C C C	1		97,117 \$	100,035 \$	103,041 \$	106,136 \$	109,325 \$	112,609 \$	115,992 \$	119,476 \$	123,065 \$	126,762 \$	130,
																	4	+	
tal State & Local TIR Available		\$	132,927 \$	\$ 136,922	\$ 141,037	\$ 145,276	\$ 149,642	\$ 154,138 \$	158,770 \$	163,540 \$	168,454 \$	173,515 \$	178,728 \$	184,097 \$	189,628 \$	195,324 \$	201,191 \$	207,234 \$	213
EVELOPER	Beginning Balance																		
EVELOPER Reimbursement Balance		9.258 Ś	4.716.331	\$ 4.579.409	\$ 4.438.372	\$ 4.293.096	\$ 4.143.454	\$ 3.989.316 \$	3.830.546 \$	3.667.006 \$	3,498,552 \$	3.325.037 Ś	3.146.309 \$	2.962.212 \$	2.772.584 \$	2.577.260 \$	2.376.070 Ś	2.168.835 \$	1.955.
			, , , , , , , , , , , , , , , , , , , ,	,		. , ,	. , ., .											,,	
ISUDA Liquing Development Activities Cost	\$ 4.849	9,258 \$	132,927	\$ 136,922	\$ 141,037	\$ 145,276	\$ 149,642	\$ 154,138 \$	158,770 \$	163,540 \$	168,454 \$	172 515 6	178,728 \$	184,097 \$	189,628 \$	195,324 \$	201,191 \$	207,234 \$	213,
ISHDA Housing Development Activities Cost State Tax Reimbursement	⇒ 4,845	<del>3,238 \$</del>	51.618	5 <u>136,922</u> 5 53,169				\$ <u>134,138</u> \$ \$ 59,854 \$	61.653 \$	63.505 \$	65,413 \$	173,515 \$ 67,379 \$	69.403 \$	71,488 \$	73,635 \$	75,847 \$	78,126 \$	80.472 \$	82,8
Local Tax Reimbursement		\$	81.309	83.753	· · · · · ·	. ,	\$ 91.533	\$	97.117 \$	100.035 \$	103.041 \$	106.136 \$	109.325 \$	112.609 \$	115.992 \$	119.476 \$	123,065 \$	126.762 \$	130,
Total MSHDA Reimbursement Balance			4,716,331			, .,	1		3,830,546 \$	3,667,006 \$	3,498,552 \$	3,325,037 \$	3,146,309 \$	2,962,212 \$	2,772,584 \$	2,577,260 \$	2,376,070 \$	2,168,835 \$	1,955
Total WishDA Reinbursement Balance		Ļ	4,710,331   -	5 4,573,403	2 4,430,372	\$ 4,233,030	J 4,14J,4J4	5 5,585,510	3,830,340 \$	3,007,000 \$	5,430,552	3,323,037 2	5,140,303	2,302,212	2,112,304 2	2,377,200 2	2,370,070	2,108,855 2	1,900
LE Environmental Costs	\$	- \$	- 7	Ś -	\$ -	\$ -	\$ -	\$ - \$	- \$	- \$	- \$	- \$	- \$	- \$	- \$	- \$	- \$	- \$	
State Tax Reimbursement		\$	- 9	<b>-</b>	\$ -	\$-	\$ -	\$ - \$	- \$	- \$	- \$	- \$	- \$	- \$	- \$	- \$	- \$	- \$	
Local Tax Reimbursement		\$	- 4	\$ -	\$-	\$-	\$ -	\$-\$	- \$	- \$	- \$	- \$	- \$	- \$	- \$	- \$	- \$	- \$	
Total EGLE Reimbursement Balance		\$	- 9	ŝ -	\$ -	\$ -	\$ -	\$ - \$	- \$	- \$	- \$	- \$	- \$	- \$	- \$	- \$	- \$	- \$	
cal Only Costs	\$	- \$		¢	\$ -	\$ -	\$ -	\$ - \$	- \$	- \$	- \$	- \$	- \$	- \$	- \$	- \$	- \$	- \$	
Local Tax Reimbursement	ر.	- ,3	- 9				,		- \$	- \$	- \$	- \$	- \$	- \$	- \$	- \$	- \$	- \$	
Total Local Only Reimbursement Balance		Ş		,	\$ - \$ -	,				- \$	- \$	- \$	- \$	- \$	- \$	- \$	- \$	- \$	
	•											1.1							
erest Costs	\$	- \$	- Ş		\$ -					- \$	- \$	- \$	- \$	- \$	- \$	- \$	- \$	- \$	
State Tax Reimbursement		\$	- 9	,	- <b>-</b>	,				- \$	- \$	- \$	- \$	- \$	- \$	- \$	- \$	- \$	
Local Tax Reimbursement		\$	- 9	,						- \$	- \$	- \$	- \$	- \$	- \$	- \$	- \$	- \$	
Total Interest Reimbursement Balance		\$		ŝ -	\$ -	\$ -	\$ -	\$ - \$	- \$	- \$	- \$	- \$	- \$	- \$	- \$	- \$	- \$	-   \$	
otal Annual Developer Reimbursement		\$	132,927 9	\$ 136,922	\$ 141,037	\$ 145,276	\$ 149,642	\$ 154,138 \$	158,770 \$	163,540 \$	168,454 \$	173,515 \$	178,728 \$	184,097 \$	189,628 \$	195,324 \$	201,191 \$	207,234 \$	213,-
			· · ·																
LOCAL BROWNFIELD REVOLVING FUND																			

LOCAL DROWN IEED REVOLVING FORD																		
LBRF Deposits *	\$	- \$	- \$	- \$	- \$	-												
State Tax Capture	\$	- \$	- \$	- \$	- \$	- \$	- \$	- \$	- \$	- \$	- \$	- \$	- \$	- \$	- \$	- \$	- \$	-
Local Tax Capture	\$	- \$	- \$	- \$	- \$	- \$	- \$	- \$	- \$	- \$	- \$	- \$	- \$	- \$	- \$	- \$	- \$	-
Total LBRF Capture	\$-	\$	- \$	- \$	- \$	- \$	- \$	- \$	- \$	- \$	- \$	- \$	- \$	- \$	- \$	- \$	- \$	-
	 * I la ta fiva v	a are of a and	ture for LDDC C	) an a aita aftar alia	ible estivities are	raimahuraad May	he taken from F		a mlu (									

\* Up to five years of capture for LBRF Deposits after eligible activities are reimbursed. May be taken from EGLE & Local TIR only.

Footnotes: Amounts provided are estimates based on the assumptions used as of the date of this table. Actual tax payments and reimbursement amounts will vary based on

# 7850 E. Jefferson Building #3

 Table 4 - Brownfield Plan Reimbursement

1000         2004         2004         2006         2007         2008         2007         2008         2007         2008         2007         2008         2007         2008         2007         2008         2007         2008         2007         2008         2007         2008         2007         2008         2007         2008 <th< th=""><th></th><th></th><th>18</th><th>19</th><th>20</th><th>21</th><th>22</th><th>23</th><th>24</th><th>25</th><th>26</th><th>27</th><th>28</th><th>29</th><th>30</th><th></th></th<>			18	19	20	21	22	23	24	25	26	27	28	29	30	
Table State According Lengende       S       98,168       S       101,100       S       101,403       S			2043	2044	2045				2049			2052	2053			TOTAL
State 12/79       12/79	Total State Incremental Revenue		\$ 98,158 \$	101.106 \$		107.270 \$	110.492 \$	113.810 \$	117.228 \$			128,108 \$				\$ 2,825,243
State TA statele for Remburgenent       \$       68,779       69,789       69,799       69,799       69,799       69,799       69,799       69,799	State Brownfield Redevelopment Fund (3 mils of SET)		\$ 12.779 \$	13.163 Ś	13.558 Ś	13.966 Ś	14.385 Ś	, .	, .	15.720	/ /	-, ,	. , ,	,	/	\$ 281,850
DBA Administrative Fee       15.0%       5       41.00%       5       42.20%       5       42.20%       5       42.20%       5       42.20%       5       42.20%       5       42.20%       5       42.20%       5       42.20%       5       42.20%       5       224.20%       5		:		· · · · · · · · · · · · · · · · · · ·		· · · · · ·	· · · · · ·	· · · · · · · · · · · · · · · · · · ·	· · · · · · · · · · · · · · · · · · ·		124,373 \$	128,108 \$	131,954 \$	135,916 \$	139,997	· · · · · · · · · · · · · · · · · · ·
cold If A wallable for Reinforcement       s       134.30       s       134.30       s       134.30       s       135.30       s	Total Local Incremental Revenue	:	\$ 175,547 \$	180,819 \$	186,249 \$	191,843 \$	197,604 \$	203,538 \$	209,650 \$	215,946 \$	222,430 \$	229,109 \$	235,988 \$	243,074 \$	250,372	\$ 5,052,676
Statistical State & Local TR Available         S         219,870         226,870         S         247,496         S         247,796         S         330,681         S         310,757         S         327,15         327,16         330,681         S         0         S         S         S         S	BRA Administrative Fee	15.0%	\$ 41,056 \$	42,289 \$	43,559 \$	44,867 \$	46,214 \$	47,602 \$	49,032 \$	50,504 \$	52,021 \$	53,583 \$	55,191 \$	56,848 \$	58,555	\$ 1,181,688
DepketOPER         DepketO	Local TIR Available for Reimbursement	:	\$ 134,491 \$	138,530 \$	142,691 \$	146,976 \$	151,390 \$	155,936 \$	160,619 \$	165,442 \$	170,409 \$	175,526 \$	180,797 \$	186,225 \$	191,816	\$ 3,870,989
DVLODER         Balancia           DEVELODER         6         6         7	Total State & Local TIR Available	:	\$ 219,870 \$	226,473 \$	233,275 \$	240,281 \$	247,496 \$	254,929 \$	262,584 \$	270,469 \$	294,783 \$	303,634 \$	312,751 \$	322,141 \$	331,814	\$ 6,414,381
OPENSIONE       \$       4.4492.28       \$       1.735,507       \$       1.205,778       \$       1.205,778       \$       2.735,787       \$       1.205,778       \$       2.735,787       \$       1.205,778       \$       2.735,787       \$       1.205,778       \$       2.735,787       \$       2.735,787       \$       1.205,778       \$       2.735,787       \$ <th< td=""><td></td><td></td><td></td><td></td><td></td><td></td><td></td><td></td><td></td><td></td><td></td><td></td><td></td><td></td><td></td><td></td></th<>																
State Tax Reinbursement         S         4,849,258         S         219,870         S         226,473         S         247,496         S         262,584         S				4 500 004 6	4 975 759 4	4 005 470 4	707.000	500.050 Å	070 4C0 4							
Static Activities Cost         \$         4.849229         \$         219.870         \$         226.473         \$         247.496         \$         226.473         \$         233.275         \$         247.496         \$         270.496         \$         >         \$        <	DEVELOPER Reimbursement Balance	\$ 4,849,258	5 1,735,507   \$	1,509,034   \$	1,275,759   \$	1,035,478   \$	787,982 Ş	533,053   Ş	270,469   \$	0   \$	0   \$	0   \$	0   \$	0   \$	0	
State Tax Reimbursement       S       8       7743       9       9743       9       93.005       9       90.903       101.906       8       105.027       8       -       8       8       8																
State Tax Reimbursement       S       8       7743       9       9743       9       93.005       9       90.903       101.906       8       105.027       8       -       8       8       8																
Local Dax Neimbursement       \$       134.491       \$       138.500       \$       146.976       \$       105.967       \$       106.070       \$       106.070       \$       106.070       \$       106.070       \$       106.070       \$       106.070       \$       106.070       \$       106.070       \$       106.070       \$       106.070       \$       106.070       \$       106.070       \$       106.070       \$       106.070       \$       106.070       \$       \$	MSHDA Housing Development Activities Cost	\$ 4,849,258	\$ 219,870 \$	226,473 \$	233,275 \$	240,281 \$	247,496 \$	254,929 \$	262,584 \$	270,469 \$	- \$	- \$	- \$	- \$	-	\$ 4,849,258
Total M3hDA Reimbursement Balance       \$       1,735,507       \$       1,500,034       \$       1,735,759       \$       1,5       5	State Tax Reimbursement		\$ 85,379 \$	87,943 \$	90,584 \$	93,305 \$	96,107 \$	98,993 \$	101,966 \$	105,027 \$	- \$	- \$	- \$	- \$	-	\$ 1,883,043
Site Tax Reinbursement       S <td>Local Tax Reimbursement</td> <td></td> <td>\$ 134,491   \$</td> <td>138,530 \$</td> <td>142,691 \$</td> <td>146,976 \$</td> <td>151,390 \$</td> <td>155,936 \$</td> <td>160,619 \$</td> <td>165,442 \$</td> <td>- \$</td> <td>- \$</td> <td>- \$</td> <td>- \$</td> <td>-</td> <td>\$ 2,966,215</td>	Local Tax Reimbursement		\$ 134,491   \$	138,530 \$	142,691 \$	146,976 \$	151,390 \$	155,936 \$	160,619 \$	165,442 \$	- \$	- \$	- \$	- \$	-	\$ 2,966,215
State Tax Reimbursement       S <td>Total MSHDA Reimbursement Balance</td> <td></td> <td>\$ 1,735,507 \$</td> <td>1,509,034 \$</td> <td>1,275,759 \$</td> <td>1,035,478 \$</td> <td>787,982 \$</td> <td>533,053 \$</td> <td>270,469 \$</td> <td>0 \$</td> <td>0\$</td> <td>0 \$</td> <td>0\$</td> <td>0 \$</td> <td>0</td> <td>\$-</td>	Total MSHDA Reimbursement Balance		\$ 1,735,507 \$	1,509,034 \$	1,275,759 \$	1,035,478 \$	787,982 \$	533,053 \$	270,469 \$	0 \$	0\$	0 \$	0\$	0 \$	0	\$-
Local Tax Reimbursement       S <td>EGLE Environmental Costs</td> <td>\$ -</td> <td>\$ - \$</td> <td>- \$</td> <td>-</td> <td>\$-</td>	EGLE Environmental Costs	\$ -	\$ - \$	- \$	- \$	- \$	- \$	- \$	- \$	- \$	- \$	- \$	- \$	- \$	-	\$-
Total EGLE Reimbursement Balance       \$	State Tax Reimbursement		\$-\$	- \$	- \$	- \$	- \$	- \$	- \$	- \$	- \$	- \$	- \$	- \$	-	\$-
Local Only Casts       \$	Local Tax Reimbursement		\$- \$	- \$	- \$	- \$	- \$	- \$	- \$	- \$	- \$	- \$	- \$	- \$	-	\$-
Local Tax Reimbursement       S <td>Total EGLE Reimbursement Balance</td> <td></td> <td>\$ - \$</td> <td>- \$</td> <td>-</td> <td>\$-</td>	Total EGLE Reimbursement Balance		\$ - \$	- \$	- \$	- \$	- \$	- \$	- \$	- \$	- \$	- \$	- \$	- \$	-	\$-
Total Local Only Reimbursement Balance       \$	Local Only Costs	\$ -	\$ - \$	- \$	- \$	- \$	- \$	- \$	- \$	- \$	- \$	- \$	- \$	- \$	-	\$ -
Interest Costs       5       5       -	Local Tax Reimbursement		\$-\$	- \$	- \$	- \$	- \$	- \$	- \$	- \$	- \$	- \$	- \$	- \$	-	\$-
State Tax Reimbursement       \$ <td>Total Local Only Reimbursement Balance</td> <td></td> <td>\$ - \$</td> <td>- \$</td> <td>-</td> <td>\$-</td>	Total Local Only Reimbursement Balance		\$ - \$	- \$	- \$	- \$	- \$	- \$	- \$	- \$	- \$	- \$	- \$	- \$	-	\$-
Local Tax Reimbursement       \$       -       \$ <td>Interest Costs</td> <td>\$ - ;</td> <td>\$ - \$</td> <td>- \$</td> <td>-</td> <td>\$ -</td>	Interest Costs	\$ - ;	\$ - \$	- \$	- \$	- \$	- \$	- \$	- \$	- \$	- \$	- \$	- \$	- \$	-	\$ -
Total Interest Reimbursement Balance       \$	State Tax Reimbursement		\$-\$	- \$	- \$	- \$	- \$	- \$	- \$	- \$	- \$	- \$	- \$	- \$	-	\$-
Total Annual Developer Reimbursement       \$ 219,870       \$ 226,473       \$ 233,275       \$ 240,281       \$ 247,496       \$ 254,929       \$ 262,584       \$ 270,469       \$ -	Local Tax Reimbursement		\$-\$	- \$	- \$	- \$	- \$	- \$	- \$	- \$	- \$	- \$	- \$	- \$	-	\$-
Local BROWNFIELD REVOLVING FUND       \$	Total Interest Reimbursement Balance		\$ - \$	- \$	- \$	- \$	- \$	- \$	- \$	- \$	- \$	- \$	- \$	- \$	-	\$-
LBRF Deposits*         State Tax Capture       \$\$	Total Annual Developer Reimbursement		\$ 219,870 \$	226,473 \$	233,275 \$	240,281 \$	247,496 \$	254,929 \$	262,584 \$	270,469 \$	- \$	- \$	- \$	- \$	-	\$ 4,849,258
LBRF Deposits *         State Tax Capture       \$\$ <td></td>																
State Tax Capture       \$																
Local Tax Capture \$ - \$ - \$ - \$ - \$ - \$ - \$ - \$ - \$ - \$	· ·		ć _   ć	ć		ć	ć		ć	ć	121 272 ¢	129 109 ¢	121 051 ¢	125 016 ¢	120 007	\$ 660,350
			· · · · ·					· · · · · ·					, ,		, <u>, , , , , , , , , , , , , , , , , , </u>	
	Total LBRF Capture	3	- <del>7</del>	- \$ - \$	- \$	- Ş	- \$ - <b>\$</b>	- \$ - \$	- \$	- \$ - <b>\$</b>	294,783 \$	303,634 \$	312,751 \$	322,141 \$	331,814	



# ATTACHMENT G

**Developer Background** 

# Ginosko Development Company

Revitalizing Communities through Successful Housing Redevelopment

All Information Contained herein is Proprietary and Confidential Property of Ginosko Development Company



41800 West 11 Mile Road, Suite 209 Novi, MI 48375 <u>http://www.ginosko.com/</u> 248.513.4900: Direct 48.513.4904: Fax





Ginosko Development Company

# **Corporate Background**

Ginosko Development Company | 2



#### FIRM OVERVIEW

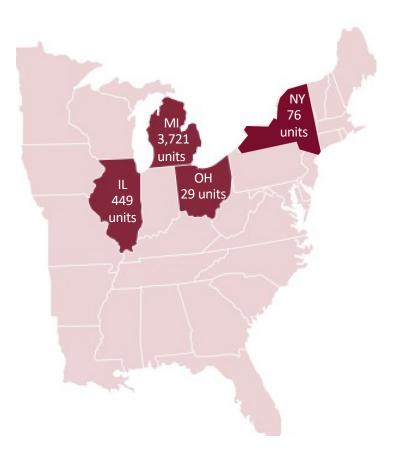
A real estate development company specializing in quality affordable housing creation and preservation.

Founded in 2002, Ginosko Development Company (GDC) began by recognizing the growing demands of establishing and preserving safe, quality residences for the full spectrum of socio-economic households.

GDC develops, acquires, repositions, and manages affordable multifamily properties in the U.S., primarily in the Midwestern region, with a focus to expand to select U.S. markets. GDC is involved in all aspects of multifamily residential housing development, construction, ownership, and management.

Through GDC's **20 years of affordable housing experience**, it has identified and created unique **strategies to increase net distributable proceeds to owners/investors and decrease the housing cost burden to renters, especially low-income renters**.

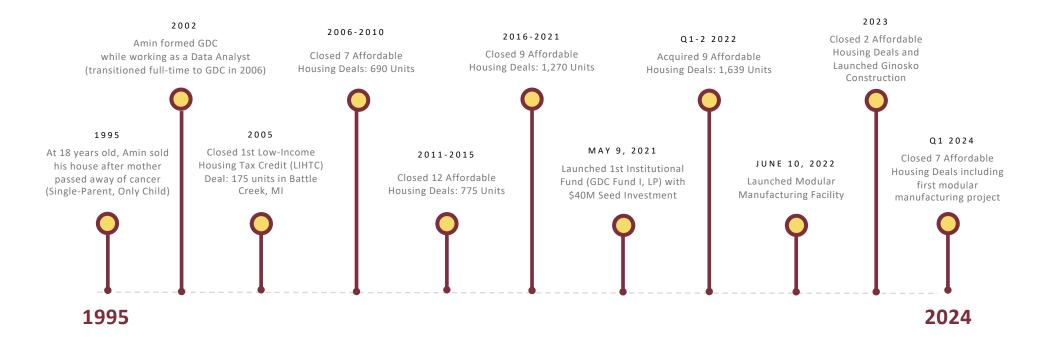
Square Feet Owned	4,281,676
Properties Owned	38
Units Owned	4 , 5 5 0
Capitalized Value	\$560 MILLION





#### **CORPORATE GROWTH TIMELINE**

Two decades of consistent growth developing, acquiring, and repositioning multifamily assets.



Ginosko Development Company | 4



#### SENIOR TEAM OVERVIEW



Amin Irving FOUNDER, CEO & PRESIDENT 24 Years Industry Experience 22 Years with GDC 51% Ownership



Mary Tischler, CPA

27 Years Industry Experience 12 Years with GDC 49% Ownership GDC is a recognized market leader with extensive industry relationships and track record of creative deal sourcing and structuring, thorough execution, and effective asset management.



# Michael Stefanko, ESQ

17 Years Industry Experience 4 Years with GDC 15 Years indirectly with GDC



Nathan Keup

20 Years Industry Experience 8 Years with GDC



Kenne Currie, RBL

14 Years Industry Experience 4 Years with GDC



Michael Schilling VP OF ASSET MANAGEMENT

13 Years Industry Experience 1 Year with GDC



Paula Cudney VP OF Finance

20 Years Industry Experience 1 Year with GDC

Ginosko Development Company | 5



#### **TEAM BIOGRAPHIES**

#### Amin Irving CEO & PRESIDENT

Mr. Irving is the Founder, President, and CEO of Ginosko Development Company with a capitalized portfolio value of over \$560 Million. He is responsible for the overall performance and operation of all divisions of the GDC family of companies.

Mr. Irving has had previous work experience which, includes Investment Banking in New York City, where he has gained wisdom in effectively and efficiently operating development projects. In Citigroup's Real Estate Equity Division, Mr. Irving conducted various financial analyses for Sale-Leaseback and Synthetic-Lease deals valued over \$450 million. Some notable deals include Huntington Bank and Samsung properties. However, while in New York, Mr. Irving realized that money didn't buy him happiness and moved back to Michigan where he became an Analyst responsible for turning data into information while working for a Medicaid HMO. He single-handedly found \$4 Million in annual savings for a company on the brink of insolvency.

Mr. Irving currently serves on the Board of Directors for the Michigan Housing Council and the Modular Builders Institute and is an Advisory Council Member for Urban Land Institute's (ULI) Local Council and has served as the Chairman of the Board the Area Agency on Aging 1-B. Mr. Irving was awarded the Crain's Detroit Business Top 40 Businessperson's under 40 years old in 2008 and awarded the semi-decade Crain's Detroit Business Top 30 Notable Real Estate Executives in 2021.

Amin graduated from the University of Michigan Ross School of Business in Ann Arbor majoring in Finance and Real Estate. He was the recipient of the University of Michigan Achievement Award.

Amin is the proud husband of Tiffaney Irving and a proud father of their four children.

# Mary Tischler, CPA

Ms. Tischler is responsible for all financial accounting and reporting functions for the GDC family of companies, including financial statements and operating budgets, debt and equity financing, and internal controls.

Mary comes to GDC with over twenty years of tax, public accounting and financial consulting experience with a specialty in the affordable housing industry. She has provided years of technical assistance and consulting to developers, contractors and property managers regarding pro-forma development and operating budget analysis, partnership and loan agreements, low-income housing tax credit and placed in service applications, LIHTC, HUD and MSHDA cost certifications, audits and tax returns.

Her experience with public charities, private foundations, and other taxexempt organizations including health and human services organizations, arts and cultural organizations, environmental and historical organizations, and membership organizations, among others, also brings an added level of skill and passion to GDC as we pursue our mission to build a brighter future today for all of our community residents, partners and other stakeholders.

Mary has also taught English in China with Oakland University and creative writing as a writer in residence in the Detroit Public Schools with the InsideOut Literary Arts Organization.

She is on the board of the Michigan Housing Council and the Oakland Township Historical Society as well as a member of the American Institute of Certified Public Accountants and the Michigan Association of Certified Public Accountants. She is a Phi Beta Kappa Graduate from James Madison College – Michigan State University with a Bachelor of Arts in Socioeconomics and Public Policy.

#### **TEAM BIOGRAPHIES**



#### Michael Stefanko, ESQ

IN-HOUSE GENERAL COUNSEL & VP OF DEVELOPMENT

Mr. Stefanko is Vice President of Development and General Counsel at Ginosko Development Company. Mike is a licensed attorney and former certified public accountant. He is responsible for the legal review of acquisition and financing due diligence and closing documents, representing Ginosko as inhouse counsel. He also manages the real estate development process for projects within GDC's pipeline and portfolio including site selection, feasibility and underwriting, purchase negotiation, financing, closings, and construction.

#### Nathan Keup

#### VP OF DEVELOPMENT

Mr. Keup is Vice President of Development at Ginosko Development Company and is responsible for managing the development process for real estate ventures undertaken by GDC. Mr. Keup manages site selection, feasibility and underwriting, purchase negotiation, financing, closings, and construction of projects within GDC's pipeline and portfolio. Mr. Keup joined Ginosko Development Company after serving as Director of Real Estate Development for a large Michigan non-profit housing organization where he was responsible for implementing over \$100M in senior housing and care developments at more than 10 new locations across Michigan.

#### Dr. Kenne Currie, RBL

CONSTRUCTION MANAGER

Dr. Currie is Ginosko Development Company's Construction Manager. Equipped with a Residential Builders License, Kenne is responsible for the preparation of all internal construction cost estimates from architectural plans & specifications, capital needs assessments, and scopes of work. Dr. Currie coordinates contractor selection and bidding via Requests For Proposals (RFP's), analyzes proposal responses, verifies qualifications of invited contractor, and recommends contractors for approval. He creates and oversees timelines, securing of permits, certificate of occupancies, subcontractor selection, ordering of materials and supplies, and maintaining budgets.

# Paula Cudney

Paula is Vice President – Finance and Controller at Ginosko Development Company and is responsible for accounting and financial reporting, financial analysis, budgeting and projections, and internal controls for the GDC group of companies and developments. Paula began her accounting career over 20 years ago in the tax department of a large, regional CPA firm, working in a variety of industries. Since leaving construction and management of multifamily, commercial, industrial and senior living properties. In addition to her technical knowledge, Paula brings strong relationship management skills to her role. Paula earned her Bachelor of Science degree in accounting from Oakland University and is a Certified Public Accountant in the State of Michigan public accounting, Paula has focused on real estate – residential home

#### Michael Schilling VP OF ASSET MANAGEMENT

Mr. Schilling is Vice President of Asset Management at Ginosko Development Company and is responsible for sustaining and enhancing existing housing projects, both new construction and acquisition/rehab through oversight of property management and compliance with regulatory agreements and requirements. Mr. Schilling joined Ginosko Development Company after serving as the Senior Vice President of Asset Management and Hospitality for a national development and management company for seven years where he oversaw a 5,000 unit portfolio of mixed use urban high-rises and garden style suburban assets. In his previous position he led a transition to establish a full-service property management company which completed the objective of owner-management. Mr. Schilling maintained relationships with attorneys, consultants, and contractors across the Midwest while leading a team of 180 associates.





Ginosko Development Company

# Appendix

Ginosko Development Company | 17



GDC has five affordable housing business models characterized by the type of affordable housing community, that may, or may not, utilize Low-Income Housing Tax Credits (LIHTC).

GDC Business Models	WITH LIHTC EXIT STRATEGY	WITHOUT LIHTC EXIT STRATEGY
Acquire Existing Multifamily LIHTC Communities	•	•
Acquire Existing Multifamily Project Based Section 8 Communities	•	•
Acquire Existing Multifamily Naturally Occurring Affordable Housing (NOAH) Communitie	S	•
Convert Multifamily Public Housing Communities with Rental Assistance Demonstration (	RAD) 🔴	
Build New Multifamily Communities with Modular Factory (LIHTC, NOAH, or RAD)	•	•

# BUSINESS MODELS $\underline{WITH}$ A LOW-INCOME HOUSING TAX CREDITS (LIHTC) EXIT STRATEGY

Equity (along with other capital) is used to effectively acquire the property with an exit strategy of placing 4% and/or 9% LIHTC's after initial acquisition:

- Acquire properties with income eligible residents that have never had LIHTC restrictions.
- Acquire existing LIHTC properties in their 12th to 15th year of compliance and apply new LIHTC's after Year 15.
- Acquire Project Based Section 8 deals and add LIHTC's.
- Build new affordable housing communities with GDC's modular factory, without violating LIHTC Placed in Service rules.

# BUSINESS MODELS $\underline{WITHOUT}$ A LOW-INCOME HOUSING TAX CREDITS (LIHTC) EXIT STRATEGY

Equity (along with other capital) is used to effectively acquire properties with the sole intent to increase cash flows in a rent (or income) restricted capacity:

- Acquire Naturally Occurring Affordable Housing (NOAH) communities with operational value-add strategies.
- Acquire Year 15 LIHTC communities with regulatory and operational valueadd strategies.
- Acquire Project Based Section 8 properties with Housing Assistance Payment (HAP) and operational value-add strategies.
- Build new affordable housing communities with GDC's modular factory while eliminating unnecessary supply chain mark-ups and passing those savings along to the residents.



# Low-Income Housing Tax Credit (LIHTC) Business Model



Cranbrook Tower Ann Arbor, Michigan

Investment Strategy	Acquire communities that are eligible for either 4% or 9% LIHTC's whereby the government essentially acts as an equity partner on the deal with regulatory restrictions on the affordable level of rent, defined as a percentage of the Area Median Income (AMI) income, on behalf of low-income families.
Investment Rationale	These communities provide large upfront cash rewards with minimal risk, providing for sustainable leasing demand and high occupancy levels. The return security of LIHTC regulatory agreements support healthy returns, immediate fees, and mitigates market downturn risk.
Sourcing	GDC utilizes LIHTC Data and sophisticated proprietary SQL algorithms to identify quality LIHTC communities. According to LIHTC User Data, there are over 30,000 opportunities in the United States that have an existing LIHTC allocation since the year 2000 and a 6M family affordable housing shortage.
Experience	GDC has acquired 22 multifamily communities with 1,706 rental units within this business model.



# Project-Based Section 8 Acquisition Business Model



Phoenix Place			
Pontiac,	Michigan		

Investment Strategy	Acquire communities that have active Housing Assistance Payment (HAP) contracts whereby a government agency pays the difference between market rents and an affordable level of rent directly to the owner, defined as 30% of a tenant's income, on behalf of low-income tenants.
Investment Rationale	A rental waiting list for these types of communities are typical, providing for sustainable leasing demand and high occupancy levels. The credit security of HAP contracts support healthy rent collections and stable cashflow and mitigate market downturn risk.
Sourcing	GDC utilizes HUD Data and sophisticated proprietary SQL algorithms to identify quality Section 8 communities. According to HUD's User Data, there are 8,816 properties in the United States that have an active project-based Section 8 contract of 60 units or more.
Experience	GDC has acquired 10 multifamily communities with 1,143 rental units within this business model.

#### Ginosko Development Company | 13



# NOAH Communities Acquisition Business Model



Investment Strategy	Acquire communities that have rental rates that are naturally affordable to households at or below 80% area median income. One primary strategy is to utilize regulatory incentives for rent restricted properties in Naturally Occurring Affordable Housing (NOAH) communities to support long-term affordability and maximize cashflows (e.g. tax abatements).
Investment Rationale	NOAH communities offer attractive demand fundamentals that support, when managed well, high occupancy and stable cashflow. Affordable communities without rent restrictions can offer a wide variety of operational and fiscal structuring opportunities such as implementing accretive municipal regulatory agreements that are generally unknown to market-rate owners.
Sourcing	Target markets that we believe are conducive for long-term sustainability of NOAH investments. We target areas where:
	1. Renter population is greater than or equal to 90% of the national average
	2. ESRI Housing Index is greater than or equal to 90% of the ESRI Housing Index
	3. Average household income is greater than or equal to 90% of the US average
	4. Population growth is greater than or equal to 33% of the US national average

Experience

Dartmouth Square Inkster, Michigan

GDC has acquired 5 multifamily communities with 866 rental
units within this business model.



# RAD Communities Acquisition Business Model

0	

Renaissance Estates of Ecorse Ecorse, Michigan

Investment Strategy	Partner with local Housing Commissions that have functionally obsolete properties eligible for HUD's Rental Assistance Demonstration (RAD) program, which allows public housing authorities (PHA) to convert operating subsidies into Project-Based Section 8 HAP contracts where the government pays the rent on behalf of low-income families.
Investment Rationale	A rental waiting list for these types of communities are typical, providing for sustainable leasing demand and high occupancy levels. The credit security of HAP contracts support healthy rent collections and stable cashflow and mitigate market downturn risk.
Sourcing	Identify specific Housing Commissions that we believe can support this investment strategy over the long-term. We target Housing Commissions that have:
	<ol> <li>Not converted any units from an operational subsidy to a rental subsidy;</li> <li>At least 60 Annual Contributions Contract (ACC) units within their portfolio;</li> <li>A HUD PHA Designation of "Standard Performer" or "High Performer"; and/or</li> <li>A current occupancy greater than 90%.</li> </ol>

Experience

Ginosko was awarded the first RAD project in Michigan in 2012, and currently owns 1 multifamily community with 200 rental units within this business model.



# New Construction with Modular Manufacturing



7850 E. Jefferson Detroit, Michigan

Investment Strategy	Build replicable affordable housing communities in strong market areas utilizing a construction method that eliminates the need for supplemental gap financing especially in eventual 4% LIHTC projects whereby the government essentially acts as an equity partner on the deal with regulatory restrictions on the affordable level of rent.
Investment Rationale	There is a significant affordable housing supply shortage in the United States. Between 2000-2020, only 1M affordable units were built and there were 7M affordable renter household formations. Many studies have concluded that no state or major metropolitan area has an adequate supply of rental housing for its poorest renters.
Sourcing	GDC utilizes HUD Data and sophisticated proprietary SQL algorithms to identify quality Section 8 communities. According to HUD's User Data, there are 8,816 properties in the United States that have an active project-based Section 8 contract of 60 units or more.
Experience	GDC has secured 6 multifamily opportunities with 415 rental units within this business model.

LEGAL



#### CONFIDENTIALITY & DISCLAIMER

THIS PRESENTATION WAS PREPARED BY REPRESENTATIVES OF GDC AND IS BEING FURNISHED SOLELY FOR THE USE OF INVESTORS IN THE FUND. NOTHING CONTAINED HEREIN SHOULD BE CONSTRUED AS LEGAL, BUSINESS OR TAX ADVICE. EACH INVESTOR SHOULD CONSULT ITS OWN ATTORNEY, BUSINESS ADVISOR AND TAX ADVISOR AS TO LEGAL, BUSINESS, TAX AND RELATED MATTERS CONCERNING THE INFORMATION CONTAINED HEREIN. ALL TIME-SENSITIVE MATERIALS ARE MADE AS OF THE END OF THE MOST RECENT QUARTER UNLESS OTHERWISE EXPRESSLY INDICATED.

THE INFORMATION CONTAINED HEREIN IS IN SUMMARY FORM FOR CONVENIENCE OF PRESENTATION. IT IS NOT COMPLETE AND IT SHOULD NOT BE RELIED UPON AS SUCH. THE INFORMATION IN THIS REPORT IS PROVIDED TO YOU AS OF THE DATES INDICATED AND THE SPONSOR DOES NOT INTEND TO UPDATE THE INFORMATION AFTER ITS DISTRIBUTION, EVEN IN THE EVENT THAT THE INFORMATION BECOMES MATERIALLY INACCURATE. THE INFORMATION CONTAINED HEREIN IS CONFIDENTIAL AND MAY NOT BE REPRODUCED IN WHOLE OR IN PART NOR DISCLOSED BY THE RECIPIENT TO ANY OTHER PARTY WITHOUT OUR PRIOR WRITTEN CONSENT. CERTAIN INFORMATION CONTAINED IN THIS REPORT MAY INCLUDE CALCULATIONS OR FIGURES THAT HAVE BEEN PREPARED INTERNALLY AND HAVE NOT BEEN AUDITED OR VERIFIED BY A THIRD PARTY. USE OF DIFFERENT METHODS FOR PREPARING, CALCULATING OR PRESENTING INFORMATION MAY LEAD TO DIFFERENT RESULTS AND SUCH DIFFERENCES MAY BE MATERIAL.

# ATTACHMENT H

**BSEED** Acknowledgement of Receipt of Environmental Documents

#### Attachment B

- TO: THE DETROIT BROWNFIELD REDEVELOPMENT AUTHORITY
- FROM: DETROIT BUILDINGS, SAFETY ENGINEERING, AND ENVIRONMENTAL DEPARTMENT
- **PROJECT:** 7850 E Jefferson
- DATE: 6/25/2024

The undersigned, from the City of Detroit, Buildings, Safety Engineering, and Environmental Department acknowledges the receipt of the environmental documents listed below, which have been submitted by ASTI on behalf of GDC-East Jefferson LLC, as developer, as part of its Brownfield Plan submittal to the Detroit Brownfield Redevelopment Authority (DBRA), for the property located at the 7850 East Jefferson redevelopment project.

- \_1\_ Phase I Environmental Site Assessment, pursuant to USEPA's. All Appropriate Inquiry using American Society of Testing Materials (ASTM) Standard E 1527-21
- \_\_1\_\_ Phase II Environmental Site Assessment, pursuant to ASTM Standard 1903 (if appropriate)
- \_\_1 \_\_ Baseline Environmental Assessment, pursuant to Part 201 of Michigan 's Natural Resources and Environmental Protection Act, MCL 324.20101 et seq. (if appropriate).
- Due Care Plan, pursuant to Part 201 of Michigan's Natural Resources and Environmental Protection Act, MCL 324.20101 et seq. (if appropriate).

Based upon its review of the above environmental documents and the representations of the developer, the City of Detroit, Buildings, Safety Engineering, and Environmental Department has determined that the documents received for this project satisfy the "Environmental Disclosure and Acknowledgement" section of the DBRA guidelines.

> City of Detroit, Buildings, Safety Engineering, and Environmental Department

By: Anita Harrington Its: Environmental Specialist III

# ATTACHMENT I

Incentive Information Chart for Detroit City Council

# **INCENTIVE INFORMATION CHART:**

Project Type	Incentive Type	Investment Amount	District	

Jobs Available							
Construction				Post Cons	truction		
Professional	Non- Professional	Skilled Labor	Non-Skilled Labor	Professional	Non- Professional	Skilled Labor	Non-Skilled Labor

- 1. What is the plan for hiring Detroiters?
- 2. Please give a detailed description of the jobs available as listed in the above chart, i.e. job type, job qualifications, etc.
- 3. Will this development cause any relocation that will create new Detroit residents?
- 4. Has the developer reached out to any community groups to discuss the project and/or any potential jobs?
- 5. When is construction slated to begin?
- 6. What is the expected completion date of construction?

# ATTACHMENT J

Affordable Housing Plan

# ATTACHMENT J

## **Affordable Housing Plan**

- A. <u>Name of Developer</u>: Ginosko Development Company, a Michigan corporation; and 7850-V Limited Dividend Housing Association, LLC, a Michigan limited liability company (collectively, the "Developer")
- B. <u>Name of Project</u>: 7850 E. Jefferson Ave Phase V (Building #3) Project
- C. <u>Address of Project</u>: 7850 E. Jefferson, Detroit, Michigan (i.e. Condominium Unit 151 – Building #3) Parcel ID #: 17000017.151
- D. Housing Development Costs: Approximately \$9.3 Million
- E. <u>Total # of Units</u>: Thirty-three (33)
- F. Total # of Affordable Units: Thirty-three (33)
- **G.** <u>**Types of Units:**</u> All units are two (2) bedrooms approximately 1,200 usable square feet

		<u>80% AMI</u>	<u>120%AMI</u>	Market Rate
Two (2) Bedroom	33	<u>17</u>	<u>16</u>	<u>0</u>
<u>Total # of Units</u>	<u>33</u>	<u>17</u>	<u>16</u>	<u>0</u>

### H. For Sale or Rental: Rental

I. <u>Public Benefit</u>: See attached Letter of Support in Attachment D to the Brownfield Plan for the Project.

### J. Evidence of Commitment by Developer to Maintain Affordability:

Per the Reimbursement Agreement, the Developer shall be required to maintain the Affordability Commitment for the duration of the life of the Brownfield Plan for the Project (i.e. twenty-five (25) years). Failure to do so will result in (i) ineligibility for reimbursement of eligible activities; and/or (ii) abolishment or termination of the Brownfield Plan for the Project.

# K. <u>Description of how the Project meets the specific housing needs of the community</u>:

A market study has been submitted to the DBRA and will be forwarded to MSHDA, along with a copy of the approved Brownfield Plan for the Project. Pursuant to the Michigan Freedom of Information Act, a copy of the market study may also be made available for review by members of the public upon written request to the DBRA. The market study shows a need for two-bedroom apartments priced at 80% to 120% AMI in the applicable area.

#### H. <u>Absorption data and/or job growth data</u>:

Absorption data can be found in the market study referenced above in Section J of this document. Job Growth data shows current area job growth at 0.21% and is expected to increase to 0.30% over the next 5 years.

## I. <u>Phasing timeline and site plans for Affordable Dwelling units and market rate</u> <u>Dwelling units</u>:

See Attachment C of the Brownfield Plan for the Project for site plans. There are no market rate units contemplated for the Project. It is currently anticipated that construction of the Project will begin in November 2024 and will be completed 12 months thereafter.

#### J. <u>Price and Income Monitoring of the Units</u>:

The price and income monitoring of the units shall be conducted by the City of Detroit by and through its Housing and Revitalization Department. The duration of such monitoring shall be for the life of the Brownfield Plan for the Project (i.e. Twenty-five (25) years).

### K. <u>Additional Considerations/Miscellaneous</u>:

Developer represents and warrants that the fit & finish of all apartment units in the Project shall be comparable to each other regardless of the income level of the occupant.



September 11, 2024

The Honorable City Council City of Detroit Coleman A. Young Municipal Center 2 Woodward Avenue, Suite 1340 Detroit, Michigan 48226

City of Detroit Brownfield Redevelopment Authority **Board of Directors** 500 Griswold Street, Suite 2200 Detroit, Michigan 48226

Re: Recommendation for Approval of the 7850 East Jefferson Avenue Brownfield Redevelopment Plan

Honorable Members of the Detroit City Council and the City of Detroit Brownfield Redevelopment Authority Board of Directors:

In accordance with the resolution of the Detroit City Council creating the City of Detroit Brownfield Redevelopment Authority (the "Authority"), the Community Advisory Committee, at its meeting of September 11, 2024, adopted a resolution approving the proposed Brownfield Plan for 7850 East Jefferson Avenue and recommending adoption of this Brownfield Plan by the Authority and City Council.

Please accept this letter of recommendation for approval from the Community Advisory Committee on the Brownfield Plan for 7850 East Jefferson Avenue.

Very truly yours,

By:

Dr. Regina Randall, Secretary Community Advisory Committee to the City of Detroit **Brownfield Redevelopment Authority** 



#### DETROIT BROWNFIELD REDEVELOPMENT AUTHORITY MINUTES OF THE REGULAR COMMUNITY ADVISORY COMMITTEE MEETING WEDNESDAY, SEPTEMBER 11, 2024, 5:00 PM

COMMITTEE MEMBERS PRESENT:	Omar Hasan Dr. Regina Randall Marloshawn Franklin George Etheridge Ponce Clay
COMMITTEE MEMBERS ABSENT:	Rico Razo Abir Ali Jeffrey Evans
OTHERS PRESENT:	Byron Osbern (DBRA-CAC)* Brian Vosburg (DEGC/DBRA) Jennifer Kanalos (DEGC/DBRA) Cora Capler (DEGC/DBRA) Sierra Spencer (DEGC/DBRA) Sidni Smith (DEGC/DBRA) Tom Wackerman (ASTI Environmental) Nathan Keup (Ginosko Development Company) Emery Matthews (Real Estate Interests) Kya Robertson Corey Levin Danielle Hall Riann Conner Paul

\*Attended via Zoom and was not counted toward quorum.



#### Call to Order

Chairperson, Mr. Razo, called the meeting to order at 5:17 p.m.

Ms. Kanalos took a roll call of the CAC Members present.

#### <u>General</u>

#### Approval of Minutes

Mr. Hasan called for approval of the minutes of the May 22, 2024 DBRA-CAC meeting, as presented.

The Committee took the following action:

Mr. Etheridge made a motion approving the minutes of the May 22, 2024, meeting, as presented. Mr. Franklin seconded the motion. DBRA-CAC Resolution Code 24-09-02-182 was approved.

#### **Projects**

#### 7850 East Jefferson Avenue Brownfield Redevelopment Plan

Mr. Vosburg provided a presentation to the CAC Members on the Housing TIF program.

Mr. Vosburg presented the 7850 East Jefferson Avenue Brownfield Redevelopment Plan.

#### Project Introduction

Ginosko Development Company is the project developer ("Developer"). The property comprising the eligible property consists of one parcel that is currently divided into 151 condominium units, consisting of 150 apartments across two new buildings, owned by separate entities and with rents between 60-80% Area Median Income (AMI), plus one condo unit which will encompass an additional 33 apartment units in a future Building #3 for a total of 184 residential units on the entire campus.

The project seeking Brownfield TIF support is Condominium unit 151, which will house Building #3 which will have a total of 33 rental apartments. It is only Condo Unit 151, and its future 33 apartment units in Building #3 (also known as Phase V), that are the subject of this Brownfield Plan. All 33 new residential units will have two-bedrooms and each of the apartments will be approximately 1,200 gross square feet. Sixteen of the new residential units will be available at 80% of AMI and 17 of the units will be available at 120% of AMI. Additional amenities will include storage and shared laundry facilities and on-site parking. Residents will enjoy a landscaped park area near the Detroit River, created as part of the land balancing required for the project, as well as connecting sidewalks planned throughout the larger community. It is currently anticipated that construction will begin in 2024.

The total investment is estimated to be \$9.3 million. The Developer is requesting \$4,849,258.00 in TIF reimbursement.

There are approximately 118 temporary construction jobs and approximately 3 permanent jobs are expected to be created by the project.

#### Property Subject to the Plan

The eligible property (the "Property") consists of one (1) parcel, 7850 East Jefferson Avenue, and is located on the south side of East Jefferson Avenue between Seyburn Street and Van Dyke Avenue in the East Riverfront neighborhood.

#### Basis of Eligibility



The Property is considered "eligible property" as defined by Act 381, Section 2 because (a) it was previously utilized for a commercial purpose; (b) is located within the City of Detroit, a qualified local governmental unit; and (c) the Property will be developed as Housing Property.

### Eligible Activities and Projected Costs

The "eligible activities" that are intended to be carried out at the Property are considered "eligible activities" as defined by Sec 2 of Act 381, because they include Project Rent Loss for attainable housing. The eligible activities are to be financed solely by the Developer. The DBRA will reimburse the Developer for the cost of approved eligible activities, but only from tax increment revenues generated and captured from the Property. No advances have been or shall be made by the City or the DBRA for the costs of eligible activities are estimated to commence within 18 months of approval of the Plan and be completed within 3 years.

### Tax Increment Financing (TIF) Capture

The Developer desires to be reimbursed for the costs of eligible activities. Tax increment revenue generated by the Property will be captured by the DBRA and used to reimburse the cost of the eligible activities completed on the Property after approval of this Plan pursuant to the terms of a Reimbursement Agreement with the DBRA.

1.	Financing Gap (Project Rent Loss) *	\$4,849,258.00
	Total Reimbursement to Developer	\$4,849,258.00
2.	Authority Administrative Costs	\$1,181,688.00
3.	State Brownfield Redevelopment Fund	\$281,850.00
4.	Local Brownfield Revolving Fund	\$1,565,123.00
	TOTAL Estimated Costs	\$7,877,920.00

#### COSTS TO BE REIMBURSED WITH TIF

\* Note: Although the project has eligible activities of \$12,301,650 in Project Rent Loss, this Plan is only requesting \$4,849,258 in TIF Reimbursement, which is the maximum amount of TIF projected to be captured over 25 years.

The actual cost of those eligible activities encompassed by this Plan that will qualify for reimbursement from tax increment revenues of the DBRA from the Property shall be governed by the terms of the Reimbursement Agreement.

#### Other Incentives

The Developer is not seeking additional incentives.

Attached for the CAC's review and approval were three (3) resolutions: 1.) a resolution supporting the Plan in the event the Committee does not deem it necessary to conduct a CAC public hearing and 2.) a resolution authorizing a public hearing in the project area and 3.) a resolution authorizing a public hearing in the project area and 3.) a resolution authorizing a public hearing in the project area and 3. The public hearing may be held jointly with any public hearing conducted by the Detroit Brownfield Redevelopment Authority.

Mr. Etheridge asked if the requested TIF amount is proportionate to the number of residential units. Mr. Vosburg stated that the requested TIF amount is not necessarily proportionate to the number of affordable residential units. Mr. Wackerman added that the amount of TIF being requested as part of the Project Rent Loss is calculated based on the number of affordable residential units and the calculation is included in the Plan.



Mr. Wackerman and Mr. Keup provided more information about the project including the plans for the residential units to the included in the project and on the larger property, the commitments to providing the residential units at various affordable rental rates, the additional costs that are part of the project but not included in the Plan, the construction timelines for the project, and the plans for outdoor spaces included in the project.

Mr. Clay asked for clarification on the locations of the three new residential buildings on the property. Mr. Keup stated that the residential development included in the Plan is closest to the Detroit Riverfront with the other two buildings not included in the Plan located along Jefferson Avenue.

Mr. Clay asked if the residential building along the Detroit Riverfront will obstruct the view of the Detroit River for the other two residential developments. Mr. Keup stated that the latest design of the residential development located closest to the Detroit River have the building at a lower height so as not to obstruct the view of the Detroit River for the other two residential developments.

Mr. Etheridge asked why the Developer is not including the costs for the environmental remediation needed on the Property in the Plan. Mr. Wackerman stated that the total eligible costs that could be included in the Plan far exceed the total TIF capture estimated to be generated by the redeveloped Property and after discussions with MSHDA, it was determined that the best path for approval of the Plan was to only include a portion of the Project Rent Loss in the Plan.

Mr. Hasan called for a motion regarding the 7850 East Jefferson Avenue Brownfield Redevelopment Plan.

Dr. Randall made a motion to recommend approval of the 7850 East Jefferson Avenue Brownfield Redevelopment Plan to the DBRA Board. Mr. Clay seconded the motion. DBRA-CAC Resolution Code 24-09-329-01 was approved.

Mr. Clay stated that he supports the project because of the access for all future residents to the Detroit Riverfront and the increased accessibility to Jefferson Avenue for the residents of the two residential developments with deeper affordability.

Mr. Etheridge made a request to the DBRA Staff to include additional information on Housing TIF in the submission to Detroit City Council for the Plan.

Ms. Capler made the CAC aware that CAC Member Byron Osbern had joined the meeting on Zoom and would not be counted toward the quorum.



### MINUTES OF THE DETROIT BROWNFIELD REDEVELOPMENT AUTHORITY PUBLIC HEARING FOR THE ARTHUR MURRAY BROWNFIELD REDEVELOPMENT PLAN

Tuesday, October 1, 2024 St. Charles Church 1491 Baldwin St. Detroit, MI 48214 5:30 PM

In attendance were:

Brian Vosburg (DEGC/DBRA) Cora Capler (DEGC/DBRA) Nathan Keup (Ginosko Development)

Mr. Vosburg called the meeting to order at 5:30 PM.

No members of the public were in attendance.

Mr. Vosburg closed the public hearing at 6:00 PM.



### CODE DBRA 24-10-329-02

### 7850 EAST JEFFERSON AVENUE PHASE V BROWNFIELD REDEVELOPMENT PLAN

WHEREAS, pursuant to 381 PA 1996, as amended ("Act 381"), the City of Detroit Brownfield Redevelopment Authority (the "DBRA") has been established by resolution of the City Council of the City of Detroit (the "City Council") for the purpose of promoting the revitalization of environmentally distressed areas in the City of Detroit; and

WHEREAS, under Act 381 the DBRA is authorized to develop and propose for adoption by City Council a brownfield plan for one or more parcels of eligible property; and

WHEREAS, in accordance with the policies, procedures and bylaws governing the DBRA, the DBRA has submitted a proposed Brownfield Plan for the **7850 East Jefferson Avenue Redevelopment Project** (the "Plan") to the Community Advisory Committee for its consideration and comment and has solicited comments by the public by publication of notice stating that the proposed Plan has been submitted to the Community Advisory Conducting a public hearing in the area to which the proposed Plan applies; and

WHEREAS, the Community Advisory Committee has considered the proposed Plan and approved a resolution recommending the approval of the proposed Plan by the DBRA and the City Council as presented by the DBRA; and

WHEREAS, in accordance with the provisions of Act 381, the Board of Directors of the DBRA has considered the proposed Plan and desires to approve the proposed Plan and to request that City Council call a public hearing to consider and adopt a resolution approving the proposed Plan.

NOW, THEREFORE, BE IT RESOLVED:

1. The Board of Directors of the DBRA has determined that the adoption of the Brownfield Plan for the **7850 East Jefferson Avenue Redevelopment Project** is in keeping with the purposes of Act 381 and recommends submittal of the Plan to City Council for approval.

2. The Board of Directors of the DBRA approves the Plan substantially in the form attached hereto and on file with the Secretary of the DBRA.

3. Any Authorized Agent of the DBRA is authorized and directed to submit a certified copy of this Resolution and the Plan to the City Clerk, together with a request that the City Council call a public hearing concerning the Plan and to take all other actions required to approve the Plan in accordance with Act 381.

4. That any one of the officers and any one of the Authorized Agents of the DBRA or any two of the Authorized Agents of the DBRA shall hereafter have the authority to negotiate and execute all documents, contracts, or other papers, and take such other actions, necessary or appropriate to implement the provisions and intent of this Resolution on behalf of the DBRA.

5. That all of the acts and transactions of any officer or authorized agent of the DBRA, in the name and on behalf of the DBRA, relating to matters contemplated by the foregoing resolutions, which acts would have been approved by the foregoing resolutions except that such acts were taken prior to execution of these resolutions, are hereby in all respects confirmed, approved and ratified.

6. All resolutions and parts of resolutions insofar as they conflict with the provisions of this resolution are rescinded.

October 23, 2024

## EXHIBIT D

# RESOLUTION CALLING A PUBLIC HEARING REGARDING APPROVAL OF THE BROWNFIELD PLAN OF THE CITY OF DETROIT BROWNFIELD REDEVELOPMENT AUTHORITY FOR 7850 EAST JEFFERSON AVENUE PHASE V REDEVELOPMENT

The following preamble and resolution were offered by Member \_\_\_\_\_\_\_\_;

WHEREAS, the City of Detroit, County of Wayne, Michigan (the "City") is authorized by the provisions of Act 381, Public Acts of Michigan, 1996 ("Act 381"), to create a brownfield redevelopment authority; and

WHEREAS, pursuant to Act 381, the City Council of the City duly established the City of Detroit Brownfield Redevelopment Authority (the "Authority"): and

WHEREAS, in accordance with the provisions of Act 381, the Authority has prepared a Brownfield Plan for the 7850 East Jefferson Avenue Phase V Redevelopment (the "Plan") and submitted the Plan to the Community Advisory Committee for review and comment; and

WHEREAS, after receipt of the recommendation of the Community Advisory Committee to approve the, the Authority has approved the Plan and forwarded it to City Council with a request for its approval; and

WHEREAS, prior to approval of the Plan, the City Council is required to hold a public hearing in connection with consideration of the Plan pursuant to Act 381.

NOW, THEREFORE, BE IT RESOLVED THAT:

1. The City Council hereby acknowledges receipt of the Plan from the Authority.

2. A public hearing is hereby called on Thursday, the 14<sup>th</sup> day of November, 2024 at 10:20 AM, prevailing Eastern Time, to be held in-person in the Council Chambers, 13<sup>th</sup> Floor of the Coleman A. Young Municipal Center in the City and via the Zoom teleconferencing platform, to consider adoption by the City Council of a resolution approving the Plan.

3. All resolutions and parts of resolutions insofar as they conflict with the provisions of this resolution are rescinded.

4. The City Clerk is requested to submit three (3) certified copies of this resolution to the DBRA, 500 Griswold Street, Suite 2200, Detroit, MI 48226.

AYES:	Members
NAYS:	Members

RESOLUTION DECLARED ADOPTED.

WAIVER OF RECONSIDERATION

Janice Winfrey, City Clerk City of Detroit County of Wayne, Michigan

## RESOLUTION APPROVING BROWNFIELD PLAN OF THE CITY OF DETROIT BROWNFIELD REDEVELOPMENT AUTHORITY FOR THE 7850 EAST JEFFERSON AVENUE PHASE V REDEVELOPMENT PROJECT

City of Detroit County of Wayne, Michigan

WHEREAS, pursuant to 381 PA 1996, as amended ("Act 381"), the City of Detroit Brownfield Redevelopment Authority ("Authority") has been established by resolution of the City Council of the City of Detroit (the "City") for the purpose of promoting the revitalization of eligible properties in the City; and

**WHEREAS**, under Act 381 the Authority is authorized to develop and propose for adoption by City Council a brownfield plan for one (1) or more parcels of eligible property; and

**WHEREAS**, pursuant to the resolution establishing the Authority and the bylaws of the Authority, the Authority has submitted a proposed Brownfield Plan for the 7850 East Jefferson Avenue Phase V Redevelopment Project (the "Plan"); and

**WHEREAS,** the Authority submitted the Plan to the Community Advisory Committee for consideration on September 11, 2024, per the provisions of the resolution establishing the Authority, and a public hearing was conducted by the Authority on October 1, 2024 to solicit comments on the proposed Plan; and

**WHEREAS**, the Community Advisory Committee recommended approval of the Plan on September 11, 2024; and

**WHEREAS**, the Authority approved the Plan on October 23, 2024 and forwarded it to the City Council with a request for its approval of the Plan; and

**WHEREAS**, the required notice of the public hearing on the Plan was given in accordance with Section 13 of Act 381; and

**WHEREAS**, the City Council held a public hearing on the proposed Plan on November 14, 2024.

# NOW, THEREFORE, BE IT RESOLVED, THAT:

1. <u>Definitions</u>. Where used in this Resolution the terms set forth below shall have the following meaning unless the context clearly requires otherwise:

"Eligible Activities" or "eligible activity" shall have the meaning described in Act 381.

"Eligible Property" means the property designated in the Plan as the Eligible Property, as described in Act 381.

"Plan" means the Plan prepared by the Authority, as transmitted to the City Council by the Authority for approval, copies of which Plan are on file in the office of the City Clerk.

"Taxing Jurisdiction" shall mean each unit of government levying an ad valorem property tax on the Eligible Property.

2. <u>Public Purpose</u>. The City Council hereby determines that the Plan constitutes a public purpose.

3. <u>Best Interest of the Public</u>. The City Council hereby determines that it is in the best interests of the public to promote the revitalization of environmentally distressed areas in the City to proceed with the Plan.

4. <u>Review Considerations</u>. As required by Act 381, the City Council has in reviewing the Plan taken into account the following considerations:

(a) Portions of the property designated in the Plan meets the definition of Eligible Property, as described in Act 381.

(b) The Plan meets the requirements set forth in section 13 of Act 381.

(c) The proposed method of financing the costs of eligible activities is feasible and the Authority has the ability to arrange the financing.

(d) The costs of eligible activities proposed are reasonable and necessary to carry out the purposes of Act 381.

(e) The amount of captured taxable value estimated to result from adoption of the Plan is reasonable.

5. <u>Approval and Adoption of Plan</u>. The Plan as submitted by the Authority is hereby approved and adopted. A copy of the Plan and all amendments thereto shall be maintained on file in the City Clerk's office.

6. <u>Preparation of Base Year Assessment Roll for the Eligible Property</u>.

(a) Within 60 days of the adoption of this Resolution, the City Assessor shall prepare the initial Base Year Assessment Roll for the Eligible Property in the Plan. The initial Base Year Assessment Roll shall list each Taxing Jurisdiction levying taxes on the Eligible Property on the effective date of this Resolution and the amount of tax revenue

derived by each Taxing Jurisdiction from ad valorem taxes on the Eligible Property, excluding millage specifically levied for the payment of principal and interest of obligations approved by the electors or obligations pledging the unlimited taxing power of the local governmental unit.

(b) The City Assessor shall transmit copies of the initial Base Year Assessment Roll to the City Treasurer, County Treasurer, Authority and each Taxing Jurisdiction which will have Tax Increment Revenues captured by the Authority, together with a notice that the Base Year Assessment Roll has been prepared in accordance with this Resolution and the Plan approved by this Resolution.

7. <u>Preparation of Annual Base Year Assessment Roll</u>. Each year within 15 days following the final equalization of the Eligible Property, the City Assessor shall prepare an updated Base Year Assessment Roll. The updated Base Year Assessment Roll shall show the information required in the initial Base Year Assessment Roll and, in addition, the Tax Increment Revenues for each Eligible Property for that year. Copies of the annual Base Year Assessment Roll shall be transmitted by the Assessor to the same persons as the initial Base Year Assessment Roll, together with a notice that it has been prepared in accordance with the Plan.

8. <u>Establishment of Project Fund; Approval of Depositary</u>. The Authority shall establish a separate fund for the Eligible Property subject to this Plan, which shall be kept in a depositary bank account or accounts in a bank or banks approved by the Treasurer of the City. All moneys received by the Authority pursuant to the Plan shall be deposited in the Project Fund for the Eligible Property. All moneys in the Project Fund and earnings thereon shall be used only in accordance with the Plan and Act 381.

9. <u>Use of Moneys in the Project Fund</u>. The moneys credited to the Project Fund and on hand therein from time to time shall be used annually to first make those payments authorized by and in accordance with the Plan and any development agreement governing such payments and then to the Local Brownfield Revolving Fund, as authorized by Act 381:

10. <u>Return of Surplus Funds to Taxing Jurisdictions</u>. The Authority shall return all surplus funds not deposited in the Local Brownfield Revolving Fund proportionately to the Taxing Jurisdictions.

11. <u>Payment of Tax Increment Revenues to Authority</u>. The municipal and the county treasurers shall, as ad valorem and specific local taxes are collected on the Eligible Property, pay the Tax Increment Revenues to the Authority for deposit in the Project Fund. The payments shall be made not more than 30 days after the Tax Increment Revenues are collected.

12. <u>Disclaimer</u>. By adoption of this Resolution and approval of the Plan, the City assumes no obligation or liability to the owner, developer, lessee or lessor of the Eligible Property for any loss or damage that may result to such persons from the adoption

of this Resolution and Plan. The City makes no guarantees or representations as to the ability of the Authority to capture tax increment revenues from the State and local school district taxes for the Plan.

13. <u>Repealer</u>. All resolutions and parts of resolutions insofar as they conflict with the provisions of this resolution be and the same hereby are rescinded.

14. The City Clerk is requested to submit four (4) certified copies of this Resolution to the DBRA, 500 Griswold Street, Suite 2200, Detroit, MI 48226

AYES: Members

NAYS: Members

RESOLUTION DECLARED ADOPTED.

Janice Winfrey, City Clerk City of Detroit County of Wayne, Michigan

WAIVER OF RECONSIDERATION IS REQUESTED

I hereby certify that the foregoing is a true and complete copy of a resolution adopted by the City Council of the City of Detroit, County of Wayne, State of Michigan, at a regular meeting held on \_\_\_\_\_\_, 2024, and that said meeting was conducted and public notice of said meeting was given pursuant to and in full compliance with the Open Meetings Act, being Act 267, Public Acts of Michigan, 1976, as amended, and that the minutes of said meeting were kept and will be or have been made available as required by said Act.

Janice Winfrey, City Clerk City of Detroit County of Wayne, Michigan