Donovan Smith Chairperson Melanie Markowicz Vice Chair/Secretary

Marcell R. Todd, Jr. Director

City of Detroit

CITY PLANNING COMMISSION 208 Coleman A. Young Municipal Center Detroit, Michigan 48226 Phone: (313) 224-6225 Fax: (313) 224-4336 e-mail: cpc@detroitmi.gov Adrian-Keith Bennett Kenneth R. Daniels David Esparza, AIA, LEED Ritchie Harrison Gwen Lewis Frederick E. Russell, Jr. Rachel M. Udabe

May 31, 2024

HONORABLE CITY COUNCIL

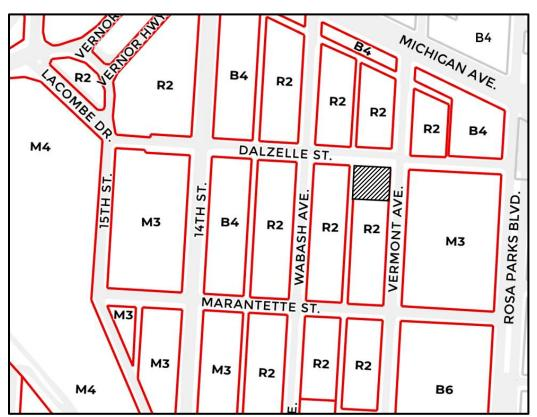
RE: Request of Parkstone Development Partners on behalf of Corktown Historic Developments, LLC to show a PD (Planned Development) zoning district where an R2 (Two-Family Residential) zoning district is currently shown on four parcels commonly known as 2099, 2087, 2081, and 2075 Vermont Street. (RECOMMEND APPROVAL WITH CONDITIONS)

BACKGROUND AND PROPOSAL

The City Planning Commission (CPC) has received a request from Parkstone Development Partners on behalf of Corktown Historic Developments, LLC to amend District Map No. 42 of the 2019 Detroit City Code, Chapter 50, Zoning, by showing a PD (Planned Development) zoning district where an R2 (Two-Family Residential) zoning district is currently shown on four parcels commonly known as 2099, 2087, 2081, and 2075 Vermont Street. The property is located at the southwest corner of Dalzelle and Vermont Streets which is south of Michigan Avenue and west of Rosa Parks Boulevard.

The subject site is currently occupied by three historic residential structures facing Vermont Street which are not proposed to be altered. This request was originally submitted in 2021 but the existing structures suffered extensive damage due to the flooding that summer and the project was delayed while repairs were underway.

The site is located in City Council District 6 and measures 0.37 acres. The proposed map amendment would permit the development of a multiple-family residential building that would consist of six townhouse units along the alley property line. The initial proposal was for five townhouse units and three stacked apartment units, but was scaled down in response to feedback at the CPC public hearing. The street side of the site contains three historic homes—a five-unit multiple-family dwelling and two single-family dwellings. The total development as newly proposed would include 13 units (seven existing and six new).



Existing Zoning Map showing subject site and surrounding area



Aerial view of property under consideration

CPC MEETINGS *Public Hearing – January 18, 2024*

On January 18, 2024, the CPC held the statutorily mandated public hearing to consider the proposed amendment. Due to issues with the notice being published on time, the hearing was continued to February 1, 2024. At the first meeting, three people spoke in support of the project, one additional person supported new development but was concerned about parking, and a fifth person was in opposition. At the second meeting, two people spoke with concerns about parking, density, and issues during the previous construction at the site.

In addition, Commissioners were concerned about trash arrangements, affordability, parking, scale, density, and appropriateness of the proposed building. There were also questions about the viability of the proposal due to proximity to overhead electrical lines in the alley. Updated regulations prohibit occupied structures within ten feet of electrical lines. A subsequent meeting with a DTE representative confirmed that the lines could be buried which would allow the building plan to proceed.



Proposed Site Plan

In response to concerns about parking and density, the development team revised the proposal to eliminate two units, reverting to an earlier version of the building as six townhouse units. The effect is a slightly smaller building (the dimension along the alley shrinks from 103 feet to 97

feet) and each of the new units would have one parking space in a garage on the ground floor (accessed from the alley). Additionally, this version of the proposal is the one that was reviewed and approved by the Historic District Commission in 2021.

CPC Recommendation & Action – May 2, 2024

On May 2, 2024, the City Planning Commission voted 6 to 1 to recommend approval of the rezoning with the recommended conditions.

STAFF ANALYSIS

Surrounding Zoning and Land Use

The zoning classification and land uses surrounding the subject area are as follows:

| North: | R2 (Two-Family Residential) – Four-unit residential building |
|--------|--|
| East: | M3 (General Industrial) – Vacant land |
| South: | R2 (Two-Family Residential) – Two-family dwelling |
| West: | R2 (Two-Family Residential) – Auto Repair Garage, 16-unit residential building |

Zoning Ordinance Approval Criteria

Section 50-3-70 of the Detroit Zoning Ordinance lists eight approval criteria on which zoning map amendments must be based. Following are the relevant criteria with CPC staff's analysis in italics:

- Whether the proposed amendment corrects an error or meets the challenge of some changing condition, trend, or fact. *The proposed amendment will meet the challenge of the demand for additional residential units in general, but especially in Corktown. Some people want to live in denser, more walkable areas with nearby commercial uses. This development would meet a small portion of that demand.*
- Whether the City and other service providers will be able to provide adequate public facilities and services to the subject property, while maintaining adequate levels of service to existing development. Adequate public services are available to service the site. Existing electrical lines in the alley will be buried to meet DTE setback requirements.
- Whether the proposed amendment will have significant adverse impacts on other property that is in the vicinity of the subject tract. Adverse impacts to surrounding properties are not expected. Although the development would bring additional residents and traffic to the area, six units is minimal compared to other recent commercial and residential developments in the neighborhood such as the Michigan Central rehabilitation, the Perennial Apartments (200+units), and the Godfrey Hotel.
- Whether the proposed rezoning will create an illegal "spot zone." *The PD District is designed as a flexible zoning district that is required to be compatible with its surroundings. It does not constitute an illegal spot zone.*

PD District Approval Criteria

In addition to the approval criteria for map amendments, Section 50-3-96 of the Zoning Ordinance lists specific approval criteria for Planned Developments. Following are the criteria with CPC staff's analysis in italics:



2099 PROPOSED BUILDING Proposed North (Dalzelle) Elevation – existing building to left



Proposed West (alley) Elevation

- 1. Whether the subject site covers a minimum of two acres of contiguous land under the control of one owner or group of owners, except, that upon determining that an adequate development can be accomplished on a parcel of lesser size, the City Planning Commission may waive this requirement and is capable of being planned and developed as one integral unit, except in unusual circumstances. *While the development does not cover two acres, the proposed development can be accomplished on the existing 0.37-acre site.*
- 2. That no other zoning district classification would be more appropriate. *No other residential zoning district would allow the proposed development without requiring variances and other non-residential zoning districts would allow commercial uses which may be inappropriate.*
- 3. That the development will result in a recognizable and substantial benefit to the ultimate users of the project and to the City, where such benefits would otherwise be unfeasible or unlikely to be achieved. The benefits can be accomplished through a higher quality unified design that would be required by the typical regulations of this chapter. These benefits shall be demonstrated in terms of preservation of natural features, unique architecture, extensive landscaping, special sensitivity to land uses in the immediate vicinity, particularly well-designed access and circulation systems, and/or integration of various site features into a unified development. *The development would not be allowed by other residential zoning districts. A business or mixed-use zoning district would allow the development but would not provide the additional oversight that is afforded by the PD district.*
- 4. Whether the location of the proposed Planned Development District is appropriate. *The location of the PD district is appropriate as the area is a mixture of zoning districts and the site is on the edge between several different districts.*

- 5. Whether the proposed planned development substantially responds to the intent of Section 503 of the Michigan Zoning Enabling Act, being MCL 125.3503, to:
 - a. Permit flexibility in the regulation of land development;
 - b. Encourage innovation in land use and variety in design, layout, and type of structures constructed;
 - c. Achieve economy and efficiency in the use of land, natural resources, energy, and the providing of public services and utilities, encourage useful open space; and
 - d. Provide better housing, employment, and shopping opportunities that are particularly suited to the needs of the residents.

The proposed development meets all four of these intents.

- 6. That the proposed type and density of use shall not result in an unreasonable increase in traffic or the use of public services, facilities and utilities, that the natural features of the subject site have the capacity to accommodate the intended development, and that the development shall not place an unreasonable burden upon surrounding land or landowners. *A similar, smaller building previously existed in the proposed location. Although the proposed building is larger, the addition of six residential units will not be a significant increase in the neighborhood.*
- 7. That the proposed planned development is consistent with the Master Plan, as determined by the Planning and Development Department (PDD). *The PDD has submitted a report confirming the proposal's consistency with the Master Plan (the full report is attached).*
- 8. Whether uses and structures that are planned for the Planned Development District comply with all applicable site design standards and use regulations which are specified in Section 50-11-15. *See the next section for discussion.*

PD District Design Criteria

In addition to the approval criteria for map amendments, Section 50-11-15 of the Zoning Ordinance lists design criteria for the evaluation of Planned Developments. Following are the relevant criteria with CPC staff's analysis in italics:

- Scale, form, massing, and density. Scale, form, massing and density should be appropriate to the nature of the project and relate well to surrounding development. *The scale and massing of the proposed development is consistent with that of surrounding development. Although the proposed building is larger than several nearby buildings, it is comparable in size to several others. Additionally, the Historic District Commission has reviewed and approved the proposal as being consistent with the elements of design for the Corktown Historic District.*
- Compatibility. The proposed development should be compatible with surrounding development in terms of land use, general appearance and function, and should not adversely affect the value of properties in the immediate vicinity. *The proposed development is compatible with surrounding development—most of the immediate area is developed with residential buildings*.
- Open space. Adequate public and private open space should be provided for light and air, landscaping and, where appropriate, for passive and active recreation. Lot size, setbacks and yard requirements are flexible, but the City Planning Commission will be guided by standards that appear in comparable zoning ordinance district classifications. *The proposed*

open space for the development is adequate and comparable to other residential zoning districts. The open space is configured differently than required in other districts which prompted the rezoning request to PD; however, adequate open space is provided.

- Preservation and restoration. Preservation and restoration of buildings having architectural or historic value should be considered a primary objective. *The existing historic houses on the site have been completely rehabilitated and would not be affected by this proposal.*

Master Plan Consistency

The subject site is located within the Corktown area of Neighborhood Cluster 4 of the Detroit Master Plan of Policies. The Future Land Use map for this area shows "RLM – Low-Medium Density Residential" for the subject property. The Planning and Development Department (PDD) has reviewed this proposed rezoning and determined that it is generally consistent with the Master Plan and would not change the overall character of the neighborhood. PDD further concluded that the building would fit the scale of the area and that the new units would not add a significant amount of traffic. The full report is attached for reference.

Community Input

The applicant canvassed the neighborhood and held an in-person community meeting in June 2021 (when this application was originally submitted). A second community meeting was held via Zoom on May 22, 2023. A total of seven people attended the meeting. Parking was the main concern of the residents and the developer will continue monitoring the parking situation.

The CPC public hearing was originally scheduled in June 2023, but several nearby residents and property owners expressed concern about the density of the proposed development and its potential effect on parking, utilities, and as a precedent for future development. In response, the applicant held several additional meetings with nearby residents and property owners and found that many support the project.

CONCLUSION & RECOMMENDATION

On May 2, 2024, the City Planning Commission voted to recommend approval of this PD modification request with the following conditions:

- 1. That all development must be in accordance with the site plan, elevations, and landscape plans in the drawings dated 4/3/2024 and prepared by Push Design, LLC.
- 2. That final site plans, elevations, lighting, landscape and signage plans be submitted by the developer to the staff of the City Planning Commission for review and approval prior to submitting applications for applicable permits.

Respectfully submitted,

DONOVAN SMITH, CHAIRPERSON

Marall R. full J.

Marcell R. Todd, Jr., Director Jamie J. Murphy, City Planner

- Attachment: Rezoning Ordinance Community Input Letters PDD Master Plan Interpretation Proposed Plans Historic District Commission staff report
- cc: Antoine Bryant, Director, PDD Karen Gage, PDD Greg Moots, PDD David Bell, Director, BSEED James Foster, BSEED Conrad Mallett, Corporation Counsel Bruce Goldman, Law Department Daniel Arking, Law Department

PREPARED BY: G. LANDSBERG

STAFF REPORT 06-09-2021 MEETINGPREPAIAPPLICATION NUMBER: 21-7292, 21-7293, 21-7294ADDRESS: 2019 DALZELLE, 2075-2087 VERMONTHISTORIC DISTRICT: CORKTOWNAPPLICANT: NICOLE RITTENOUR/PUSH DESIGN, LLCOWNER: CORKTOWN HISTORIC DEVELOPMENTS, LLCDATE OF PROVISIONALLY COMPLETE APPLICATION: 04-22-2021DATE OF STAFF SITE VISIT: 05-26-2021

SCOPE: ERECTION OF SIX (6) ATTACHED TOWNHOUSES AT REAR OF EXISTING PARCELS

EXISTING CONDITIONS

The project site combines the rear yards of three existing historic homes (2081/2087 Vermont, 2019 Dalzelle) and one vacant lot (2075 Vermont). The vicinity of the project area was far denser through much of the historic period, and until the last decade the site hosted a frame 4-unit multi-family building fronting on Dalzelle. The three historic wood-framed homes sharing the subject parcels are currently undergoing rehabilitation, previously approved by this Commission in February 2019.



View of existing conditions at 2019 Dalzelle, view towards the south from Dalzelle at alley. Staff photo, May 26, 2021.

The applicant, in their submission packet, has provided a comprehensive history of the site with reference to a series of Sanborn maps. It is not clear when the former multi-family structure was taken down, but it appears to be well before the current owner acquired the property and may have been demolished by the city. Staff could not locate an HDC approval for this action, but is not able to access our paper files.

The site's current condition has some areas of surviving lawn but is otherwise vacant and in use as a staging area for the nearby renovation work. There is a temporary construction fence at the side and alley lot lines.



View of exiting historic houses from Vermont. Note Michigan Central Terminal rising beyond. Staff photo, May 26, 2021.



View of alley looking north towards Dalzelle, project site to right. Staff photo, May 26, 2021.

PROJECT DESCRIPTION

Per the submitted drawings and narrative, the applicant is proposing to erect a new multi-family townhouse development with integrated garages, in a contemporary design, as such:

The proposed 10,185 SF building has a footprint of approximately 3400 SF and extends from the Dalzelle elevation south along the alley behind all three historic houses. The new six (6) new 2-bedroom townhouses, which are intended to form a "residential court" in combination with the houses fronting Vermont, are three (3) stories (33') in height to the parapet, with garage parking for one auto on the lower level.

The design features brick masonry (Bowerston Blush Buff Smooth juxtaposed with vertical accent brick bands) and cementious siding (smooth Hardi Artisan 6" lap siding with mitered corners). The building has a flat roof divided into roof decks for each unit, each featuring bar stock railings. Doors include solid wood swing entry doors with sidelights and aluminum garage doors. Windows are proposed to be Marvin fiberglass casement, sliding, and fixed windows.

The current vacant lot at 2075 Vermont is proposed to be landscaped as a community space, with a fire pit, yard space, and garden beds.



3D VIEW FROM CORNER OF VERMONT & DALZELLE (LOOKING SOUTHWEST)



04.22.2021 HDC12

STAFF OBSERVATIONS AND RESEARCH

- The Corktown Historic District was established in 1984.
- As a guide to new construction, the <u>Elements of Design</u> for this district does offer the following (excerpted) relevant points:
 - *Element 1, Height*: Most residential buildings in the district range from one (1) story to two and one half $(2\frac{1}{2})$ stories tall
 - *Element 2, Proportion of buildings' front facades: Proportion varies in the district, depending on the age, style and type of building*
 - *Element 3, Proportion of openings within the facades*: *Window openings are usually taller than wide, but there are also square openings and transom window openings which are wider than tall. Window openings are almost always subdivided...*
 - *Element 4, Rhythm of solids to voids in front facades*: ...post-1880s Queen Anne style buildings exhibit a greater freedom, with their bay windows and combinations of windows in gables...
 - *Element 5, Rhythm of spacing of buildings on streets*: The original pattern of spacing of buildings on streets was that of houses placed very close together.
 - *Element 6, Rhythm of entrance and/or porch projections*: Most houses in the district have projecting front porches, usually on one (1) side of the front façade and sometimes wrapping around to the side...some Victorian houses have a secondary porch on the side
 - **Element 7, Relationship of materials**: The great majority of buildings in the district are wood frame structures originally clad in clapboard with wooden skirting or brick foundations...There are some brick residential buildings in the district, the majority of these being duplexes and multi-unit dwellings
 - *Element 8, Relationship of textures:* ... Detailed brickwork on brick buildings contributes to textural interest when it exists
 - o *Element 9, Relationship of colors*: Paint colors in the district generally relate to style
 - *Element 10, Relationship of architectural details:* These generally relate to style...In general, Corktown is rich in its diversity and quality of architectural styles and detail.
 - *Element 11, Relationship of roof shapes*: Pitched roofs with frontal gables predominate in the district...commercial buildings generally have flat roofs.
 - o *Element 12, Walls of continuity*: The major wall of continuity is created by the buildings...
 - *Element 13, Relationship of significant landscape features and surface treatments:* The typical treatment of individual properties is a shallow flat front lawn area in grass turf, subdivided by a concrete walk leading to the front entrance and sometimes a concrete walk leading to the side entrance.
 - *Element 14, Relationship of open space to structures*: Open space in the form of front yards to buildings is generally very shallow
 - *Element 15, Scale of facades and façade elements:* The majority of buildings in the district are small in scale...Façade elements...are moderate in scale. Details within these elements are generally small in scale.
 - **Element 16, Directional expression of front elevations**: Two-story Italianate and Greek Revival single-family residences are vertical in directional expression...two-story Queen Anne buildings are either neutral in directional expression or have vertically expressed front facades...
 - *Element 17, Rhythm of building setbacks*: Setbacks vary from area to area...although they are usually consistent within blocks. In general, buildings have very shallow front yards...Buildings on the north-south streets and corners are very close to the front lot lines.
 - *Element 18, Relationship of lot coverage*: Lot coverage ranges...the average residential coverage being approximately forty (40) percent.
 - *Element 19, Degree of complexity within the façade:* Early buildings are simple and straightforward. Queen Anne buildings are more complex in massing and detail but are not overly complex.
 - *Element 20, Orientation, vistas, overviews*: Garages are oriented toward the alleys...the general overview is that of small-scale mixed-use neighborhood...

- *Element 21, Symmetric or asymmetric appearance*: Most buildings in the district are asymmetrical in appearance, but result in balanced compositions.
- *Element 22, General environmental character*: The Corktown Historic District, with its narrow lots, shallow front yards, and small-scaled buildings, has a low-density, urban, mixed use character of a pre-automobile city...
- The proposed dominant materials, including textured brick and modern facsimiles of historic siding, are grounded in the materials and expressions used on historic buildings in the district. The materials are combined in creative ways to yield a complex and articulated expression appropriate for the historic context.
- Although a flat-roofed single-family residential house is not common in Corktown, multi-family buildings often exhibit flat roofs.
- The project is near the outer limit of scale appropriate for the chosen site. While the proposal generally aligns with the height and massing of the corner house (i.e., the existing 2019 Dalzelle), it is far higher than the other two 1½ story structures sharing the site. However, due to the new building's clever siting at the rear alley, the smaller historic houses continue to dominate the view at the Vermont street elevation, while the considerable mass of the new structure is behind, and subservient to, the expression of the older buildings.
- The proposed townhouses are sited in a manner similar to the historic structure which once occupied the now vacant site, and are sensitively designed in quality, contextual materials of our own time. The proposed project restores some of the historically appropriate density which is a major characteristic of this district, according to both the designation report and the Elements of Design.

ISSUES

• It is staff's opinion that the proposed new construction retains the historic character of the property and district, is aligned with the district's Elements of Design, and protects and preserves the integrity of the property and the surrounding district. The project also restores density appropriate to the historic context.

RECOMMENDATION

Section 21-2-78, Determinations of Historic District Commission

The proposed new construction infills the location of a former multi-family dwelling with a structure built for the same purpose, compatible with the massing, size, scale and architectural features of its environment, and which does not destroy historic materials that characterize the property. The design includes several features to add complexity and visual interest consistent with its historic context, and is compliant with the district's Elements of Design.

Staff therefore recommends that the proposal should qualify for a Certificate of Appropriateness, as it meets the Secretary of the Interior's Standards and the Corktown Historic District's Elements of Design.

THIS IS A 3-PAGE FORM - ALL INFORMATION IS REQUIRED FOR PROJECT REVIEW

HISTORIC DISTRICT COMMISSION PROJECT REVIEW REQUEST

Date:

General

Rehab

Based on the scope of work, additional documentation may

See www.detroitmi.gov/hdc for I scope-specific requirements.

I be required.

City of Detroit - Planning & Development Department 2 Woodward Avenue, Suite 808 Detroit, Michigan 48226

PROPERTY INFORMATION

Δ

P

P

| PROPERTY INFORMATION | | | |
|--|--------------------------|----------------|-------------------------------|
| ADDRESS: | AKA: | | |
| HISTORIC DISTRICT: | | | |
| SCOPE OF WORK: Windows/ (Check ALL that apply) Windows/ | Roof/Gutters/ Chimney | Porch/ Deck | Landscape/Fence/ Tree/Park |
| New Construction | Demolition | Addition | Other: |

PPLICANT IDENTIFICATION

| ALL EIGANT IDENTI | | | | |
|------------------------------|-----------------|-------------------------|-----------------------------------|------|
| Property Owner/ Homeowner | Contractor | Tenant or Business O | Architect/Engineer/ Consultant | |
| IAME: | | _ COMPANY NAME: | | |
| DDRESS: | | _ CITY: | STATE: | ZIP: |
| HONE: | MOBILE: | | _ EMAIL: | |
| PROJECT REVIEW R | FOLIEST CHE | CKLIST | | |
| | | | | |
| lease attach the following | | - | | |
| PLEASE KEEP FILE SIZE O | F ENTIRE SUBMIS | SION UNDER 30MB* | r — | |

Completed Building Permit Application (highlighted portions only)

| ePLANS Permit Number (only applicable if you've already applied |
|---|
| for permits through ePLANS) |

Photographs of ALL sides of existing building or site

Detailed photographs of location of proposed work (photographs to show existing condition(s), design, color, & material)

Description of existing conditions (including materials and design)

Description of project (if replacing any existing material(s), include an explanation as to why replacement--rather than repair-of existing and/or construction of new is required)

Detailed scope of work (formatted as bulleted list)

Brochure/cut sheets for proposed replacement material(s) and/or product(s), as applicable

Upon receipt of this documentation, staff will review and inform you of the next steps toward obtaining your building permit from the Buildings, Safety Engineering and Environmental Department (BSEED) to perform the work.

SUBMIT COMPLETED REQUESTS TO HDC@DETROITMI.GOV

P2 - BUILDING PERMIT APPLICATION

| PROPERTY INFORMATION | | | | |
|--|---|---|---|--------------|
| | 1 | | | |
| Address: | | Floor: | Suite#:Stories: | |
| AKA: | | | | |
| Parcel ID#(s): | | | | |
| Current Legal Use of Property: | | _ Proposed l | Jse: | |
| Are there any existing buildings of | or structures on this parce | el? | Yes 🗌 No | |
| PROJECT INFORMATION | | | | |
| Permit Type: New | Alteration Additio | n Demo | olition Correct Vio | latior |
| Foundation Only Chang | | | | |
| Revision to Original Permit #: | | | | |
| Description of Work (Describe in | | | | |
| | | | | |
| | | | | |
| | □ N | IBC use chan | ge 🗌 No MBC use ch | nange |
| Included Improvements (Check | all applicable; these trade ar | eas require sepa | rate permit applications) | |
| HVAC/Mechanical Elec | ctrical Plumbing | Fire Spri | nkler System 🗌 Fire | Aları |
| Structure Type | | | | |
| New Building Existing | Structure 🗌 Tenant S | pace 🗌 (| Garage/Accessory Buildi | ng |
| Other: Size of | | | | - |
| Construction involves changes to | - | | No | |
| (e.g. interior demolition or construction | · – | | | |
| Use Group: Type | e of Construction (per curr | ent MI Bldg Coc | le Table 601) | |
| Estimated Cost of Construction | | | | |
| Structure Use | By Contractor | | By Department | |
| | | | | |
| Residential-Number of Units: | _ Office-Gross Floor Are | a | Industrial-Gross Floor Area | |
| Residential-Number of Units: Commercial-Gross Floor Area: | | | | |
| | Institutional-Gross Floo | or Area | Other-Gross Floor Area | |
| Commercial-Gross Floor Area: Proposed No. of Employees: PLOT PLAN SHALL BE submitted of | List materials to be stored in big separate sheets and sh | or Area [n the building: _ all show all ea | Other-Gross Floor Area _ | nts |
| Commercial-Gross Floor Area: Proposed No. of Employees: PLOT PLAN SHALL BE submitted of (must be correct and in detail). SH | List materials to be stored in on separate sheets and sh OW ALL streets abutting | or Area [In the building: all show all ea lot, indicate fr | Other-Gross Floor Area sements and measureme ont of lot, show all build | nts |
| Commercial-Gross Floor Area: Proposed No. of Employees: PLOT PLAN SHALL BE submitted of (must be correct and in detail). SH existing and proposed distances to | List materials to be stored in on separate sheets and sh OW ALL streets abutting o lot lines. (Building Permi | or Area h the building: all show all ea lot, indicate fr t Application C | Other-Gross Floor Area sements and measureme ont of lot, show all build ontinues on Next Page) | nts |
| Commercial-Gross Floor Area: Proposed No. of Employees: PLOT PLAN SHALL BE submitted of (must be correct and in detail). SH existing and proposed distances to | List materials to be stored in Distitutional-Gross Floo List materials to be stored in Distingtion separate sheets and sh OW ALL streets abutting Dist lines. (Building Permin For Building Departmen | or Area at the building: all show all ea lot, indicate fr t Application C at Use Only | Other-Gross Floor Area sements and measureme ont of lot, show all build ontinues on Next Page) | nts ngs, |
| Commercial-Gross Floor Area: Proposed No. of Employees: PLOT PLAN SHALL BE submitted of (must be correct and in detail). SH existing and proposed distances to Intake By: | List materials to be stored in Distitutional-Gross Floo List materials to be stored in Distingtion separate sheets and sh OW ALL streets abutting Dist lines. (Building Permin For Building Departmen | or Area at the building: all show all ea lot, indicate fr t Application C at Use Only | Other-Gross Floor Area sements and measureme ont of lot, show all build ontinues on Next Page) | nts ngs, |
| Commercial-Gross Floor Area: Proposed No. of Employees: PLOT PLAN SHALL BE submitted of (must be correct and in detail). SH existing and proposed distances to | List materials to be stored in Distitutional-Gross Floo List materials to be stored in Distingtion separate sheets and sh OW ALL streets abutting Dist lines. (Building Permin For Building Departmen | or Area at the building: all show all ea lot, indicate fr t Application C at Use Only | Other-Gross Floor Area sements and measureme ont of lot, show all build ontinues on Next Page) | nts ngs, |
| Commercial-Gross Floor Area: Proposed No. of Employees: PLOT PLAN SHALL BE submitted of (must be correct and in detail). SH existing and proposed distances to Intake By: Permit Description: | List materials to be stored in Distinct on separate sheets and show ALL streets abutting b lot lines. (Building Perminent For Building Department Date: | br Area [all show all ea lot, indicate fr t Application C at Use Only Fees D | Other-Gross Floor Area sements and measureme font of lot, show all build ontinues on Next Page) ue: DngBld? [| nts ings, |
| Commercial-Gross Floor Area: Proposed No. of Employees: PLOT PLAN SHALL BE submitted of (must be correct and in detail). SH existing and proposed distances to Intake By: Permit Description: Current Legal Land Use: | _ Institutional-Gross Floo List materials to be stored in on separate sheets and sh OW ALL streets abutting o lot lines. (Building Permin For Building Departmen Date: F | or Area at the building: all show all ea lot, indicate fr t Application C at Use Only Fees D Proposed Use: | Other-Gross Floor Area sements and measureme ont of lot, show all build ontinues on Next Page) ue: DngBld? [| nts ings, |
| Commercial-Gross Floor Area: Proposed No. of Employees: PLOT PLAN SHALL BE submitted of (must be correct and in detail). SH existing and proposed distances to Intake By: Permit Description: Current Legal Land Use: Permit#: | List materials to be stored in Distinct on separate sheets and show ALL streets abutting boolot lines. (Building Permini- For Building Department Date: Date Permit Issued: | br Area [at the building: all show all ea lot, indicate fr t Application C at Use Only Fees D Proposed Use: Per | Other-Gross Floor Area sements and measureme ont of lot, show all build ontinues on Next Page) ue: DngBld? [mit Cost: \$ | nts ings, |
| Commercial-Gross Floor Area: Proposed No. of Employees: PLOT PLAN SHALL BE submitted of (must be correct and in detail). SH existing and proposed distances to Intake By: Permit Description: Current Legal Land Use: | _ Institutional-Gross Floo _ List materials to be stored in on separate sheets and sh OW ALL streets abutting o lot lines. (Building Permit For Building Departmen Date: F Date Permit Issued: Zoning | br Area [at the building: all show all ea lot, indicate fr t Application C at Use Only Fees D Proposed Use: Per g Grant(s): | Other-Gross Floor Area sements and measureme ont of lot, show all build ontinues on Next Page) ue: DngBld? [mit Cost: \$ | nts ings, |
| Commercial-Gross Floor Area: Proposed No. of Employees: PLOT PLAN SHALL BE submitted of (must be correct and in detail). SH existing and proposed distances to Intake By: Permit Description: Current Legal Land Use: Permit#: Zoning District: Lots Combined? Yes | Institutional-Gross Floo List materials to be stored in Son separate sheets and sh OW ALL streets abutting o lot lines. (Building Permit Tor Building Departmen Date: Date: Date Permit Issued: Zonin No (attach zonin | br Area [an the building: all show all ea lot, indicate fr t Application C at Use Only Tees D Proposed Use: Per g Grant(s): ng clearance) | Other-Gross Floor Area sements and measureme font of lot, show all build ontinues on Next Page) ue: DngBld? [mit Cost: \$ | nts ings, |
| Commercial-Gross Floor Area: Proposed No. of Employees: PLOT PLAN SHALL BE submitted of (must be correct and in detail). SH existing and proposed distances to Intake By: Permit Description: Current Legal Land Use: Permit#: Zoning District: Lots Combined?Yes Revised Cost (revised permit applicate) | Institutional-Gross Flow List materials to be stored in on separate sheets and sh OW ALL streets abutting o lot lines. (Building Permit For Building Departmen Date: Date: Date: Date Permit Issued: Zoning No (attach zoning ations only) Old \$ | br Area [an the building: all show all ea lot, indicate fr t Application C at Use Only Fees D Proposed Use: Per g Grant(s): ng clearance) | Other-Gross Floor Area sements and measureme font of lot, show all build ontinues on Next Page) ue: DngBld? [mit Cost: \$ _ New \$ | nts ings, |
| Commercial-Gross Floor Area: Proposed No. of Employees: PLOT PLAN SHALL BE submitted of (must be correct and in detail). SHe existing and proposed distances to find the existing and the existing | Institutional-Gross Floor List materials to be stored in on separate sheets and sh OW ALL streets abutting o lot lines. (Building Permit For Building Departmen Date: Date Permit Issued: Date Permit Issued: Date Permit Issued: Date only) Old \$ Date: Date: | br Area [an the building: all show all ea lot, indicate fr t Application C at Use Only Fees D Proposed Use: Per g Grant(s): ng clearance) Note: | Other-Gross Floor Area | nts ings, |

IDENTIFICATION (All Fields Required) Property Owner/Homeowner Property Owner/Homeowner is Permit Applicant Name: Company Name: Address: _____ City: _____ State: __Zip: _____ Mobile: Phone: Driver's License #: Email: **Contractor** Contractor is Permit Applicant Representative Name: Company Name: City: State: Zip: Address: Phone: _____ Mobile: _____ Email: _____ City of Detroit License #: TENANT OR BUSINESS OCCUPANT Name: _____ Phone: _____ Email: _____ ARCHITECT/ENGINEER/CONSULTANT Architect/Engineer/Consultant is Permit Applicant Name: State Registration#: Expiration Date: City: State: Zip: Address: Email: Mobile: Phone: HOMEOWNER AFFIDAVIT (Only required for residential permits obtained by homeowner.) I hereby certify that I am the legal owner and occupant of the subject property and the work described on this permit application shall be completed by me. I am familiar with the applicable codes and requirements of the City of Detroit and take full responsibility for all code compliance, fees and inspections related to the installation/work herein described. I shall neither hire nor sub-contract to any other person, firm or corporation any portion of the work covered by this building permit. Print Name: ______ Signature: ______ Date: _____ Subscribed and sworn to before me this _____day of _____20 ____A.D. ____County, Michigan Signature: _____ My Commission Expires: ____ PERMIT APPLICANT SIGNATURE I hereby certify that the information on this application is true and correct. I have reviewed all deed restrictions that may apply to this construction and am aware of my responsibility thereunder. I certify that the proposed work is authorized by the owner of the record and I have been authorized to make this application as the property owner(s) authorized agent. Further I agree to conform to all applicable laws and ordinances of jurisdiction. I am aware that a permit will expire when no inspections are requested and conducted within 180 days of the date of issuance or the date of the previous inspection and that expired permits cannot be (Permit Applicant) Print Name: Driver's License #: Expiration: Subscribed and sworn to before me this _____day of _____20 ____A.D. _____County, Michigan Signature: _____ My Commission Expires: _____ Section 23a of the state construction code act of 1972, 1972PA230, MCL 125.1523A, prohibits a person from conspiring to circumvent the licensing requirements of this state relating to persons who are to perform work on a residential building or a residential structure. Visitors of Section 23a are subject to civil fines. This application can also be completed online. Visit detroitmi.gov/bseed/elaps for more information. P2 - BUILDING PERMIT

DALZELLE COURT

HISTORIC DISTRICT COMMISSION



3D STREETVIEW

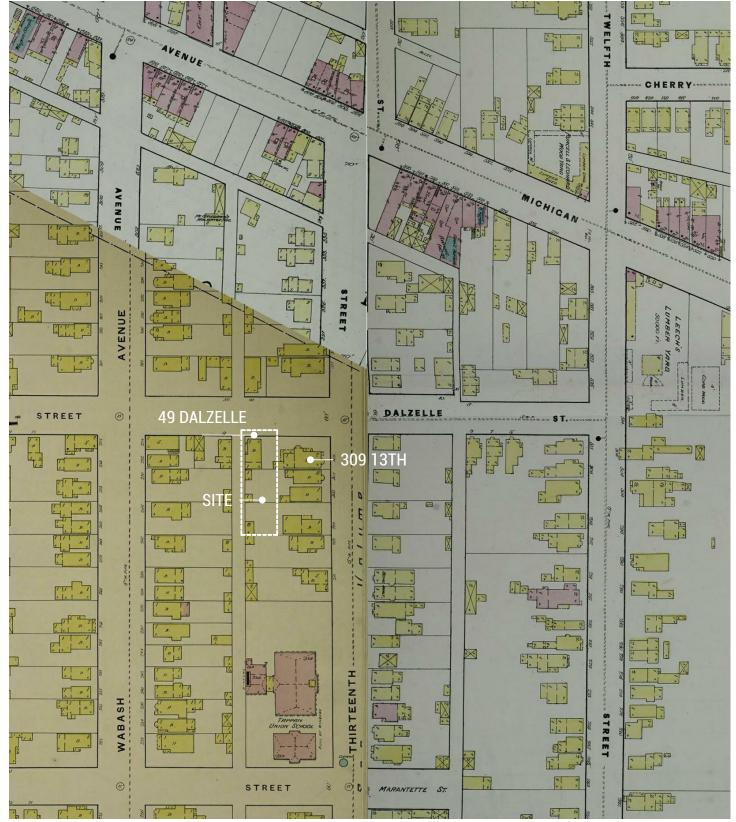


OWNER/ DEVELOPER

CORKTOWN HISTORIC DEVELOPMENTS, LLC 2014 Wabash St, Detroit, MI Drake@corktownhd.com

ARCHITECT PUSH DESIGN, LLC 2255 Wabash St, Detroit, MI nikki@PUSHDetroit.com

CONSULTANT PARKSTONE DEVELOPMENT PARTNERS tonja@parkstonedevelopment.com



1884 & 1887 DETROIT SANBORN MAPS

- 49 DALZELLE ST- SINGLE-STORY DWELLING W/ SHINGLE ROOF
 309 13TH ST TWO-STORY DWELLING W/ SHINGLE ROOF
- 307- 297 13TH ST SINGLE-STORY DWELLINGS W/ SHINGLE ROOFS
- & OUTBUILDINGS AT REAR





1938 DETROIT SANBORN MAP (WITH 1950 UPDATES)

- 2021-2019 DALZELLE ST TWO-STORY FLAT-ROOFED FRAMED BUILDING W/ CENTER MASONRY WALL & TWO-STORY REAR PORCHES
- 2099 VERMONT ST TWO-STORY DWELLING W/ SHINGLE ROOF
- 2075-2087 VERMONT ST SINGLE-STORY DWELLINGS W/ SHINGLE ROOFS & OUTBUILDINGS AT REAR

SITE HISTORY

D UPDATES) LAT-ROOFED FRAMED BUILDING RY REAR PORCHES ING W/ SHINGLE ROOF / DWELLINGS

04.22.2021 2019 DALZELLE





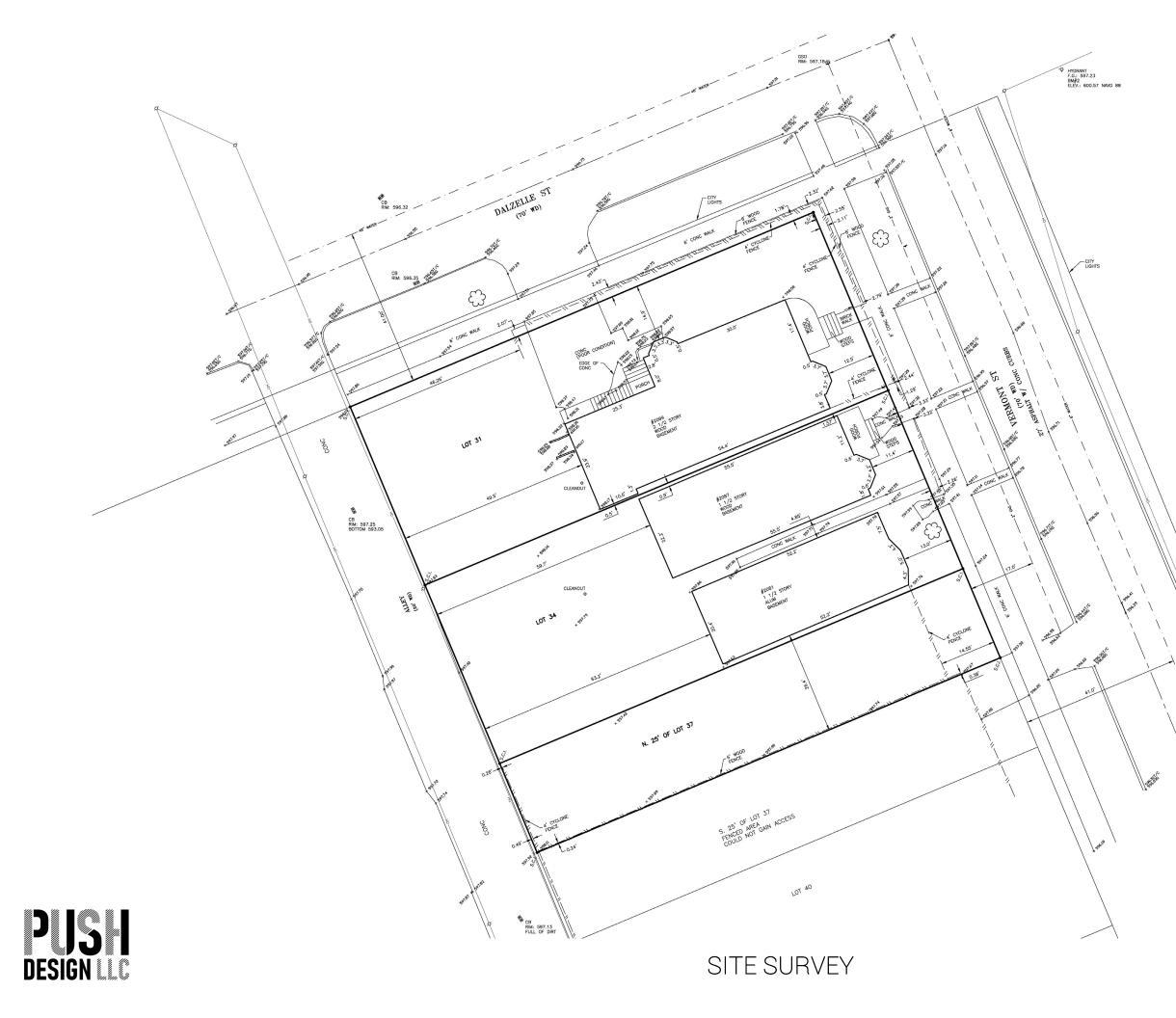


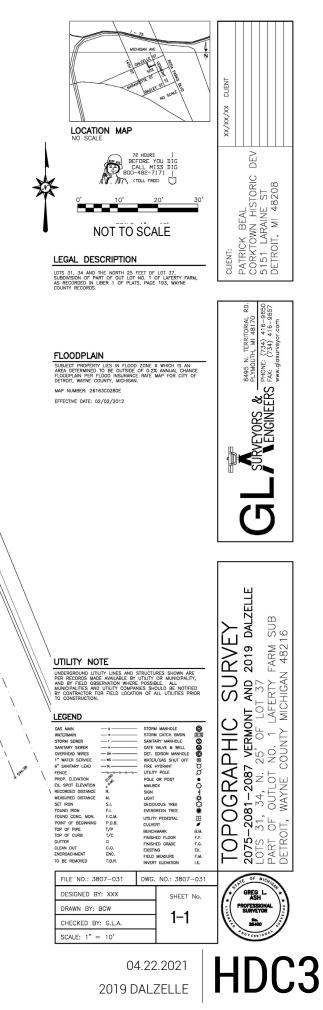
MAY 2019

PREVIOUS 4 UNIT Apartment Building On Site

JUNE 2013

04.22.2021 HDC2









LOOKING EAST






LOOKING WEST



LOOKING NORTH



LOOKING SOUTH 04.22.2021 04.22.2021 HOUSE HOUSE ADJACENT ZONED R-2 MULTI-FAMILY USE

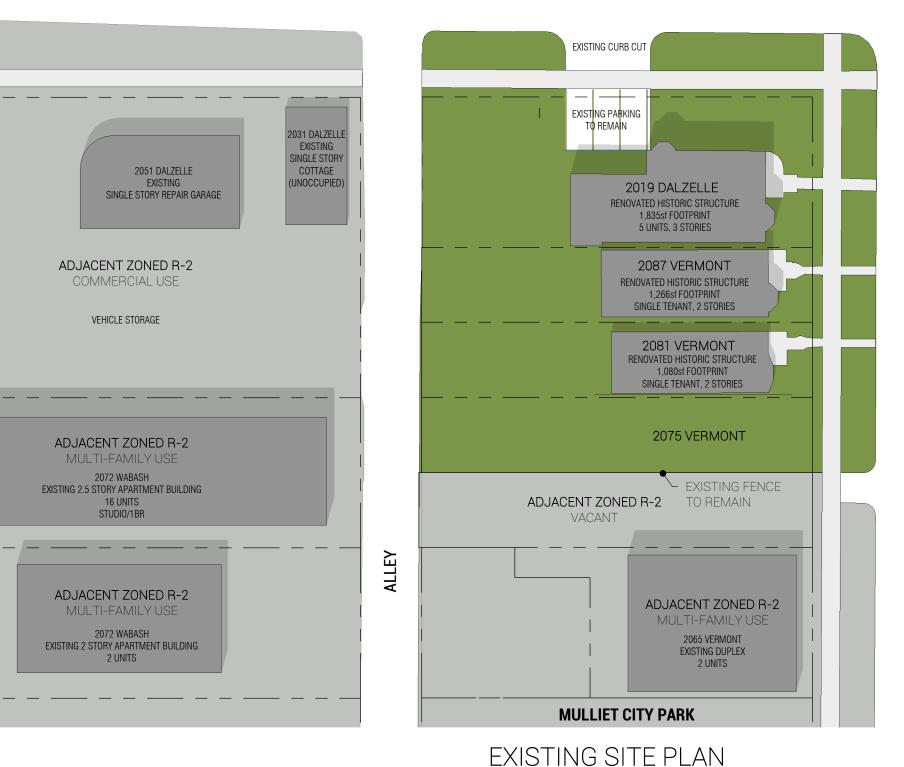
2000 DALZELLE EXISTING 2 STORY APARTMENT BUILDING 4 UNITS

ADJACENT ZONED R-2 VACANT



ADJACENT ZONED R-2 MULTI-FAMILY USE 2030 DALZELLE EXISTING 2 STORY APARTMENT BUILDING 4 UNITS

DALZELLE ST





VERMONT ST

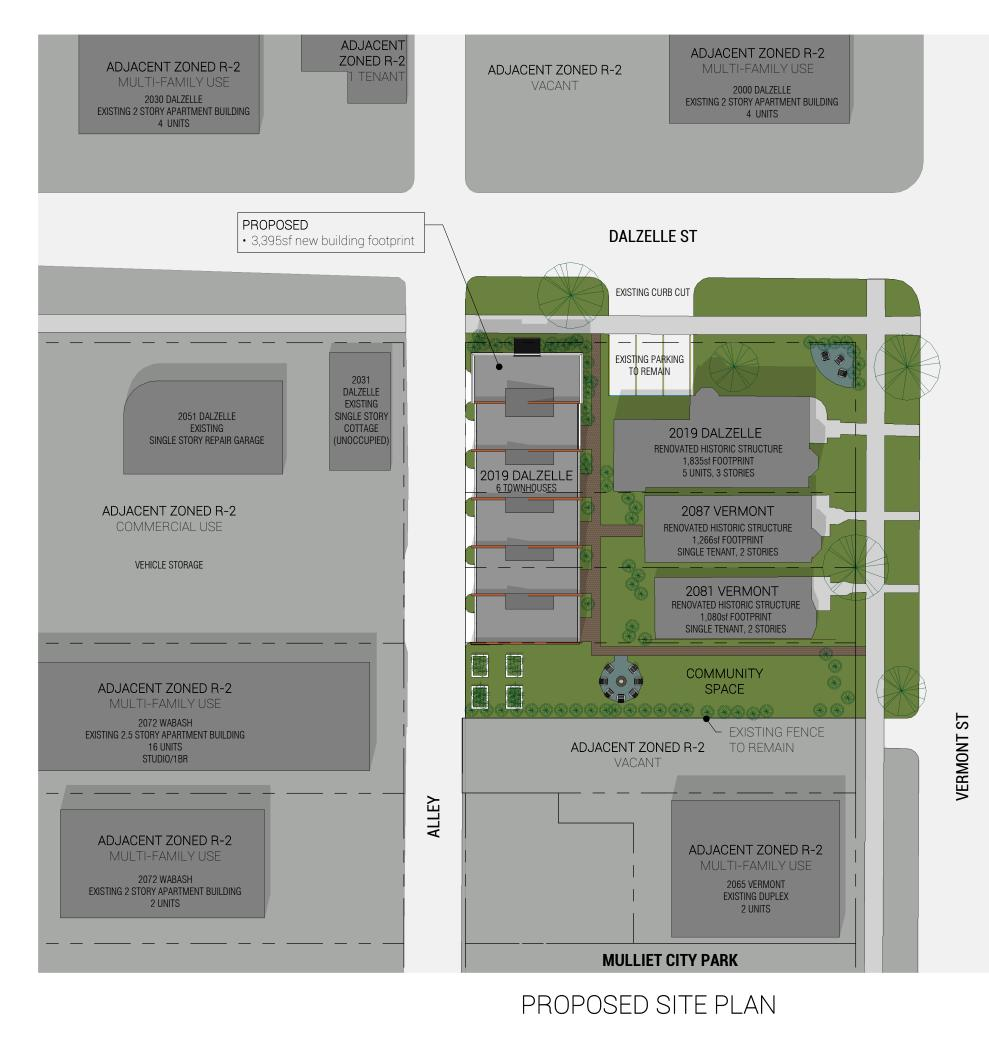


ADJACENT ZONED M-3

VACANT COMMERCIAL FORD MOTOR COMPANY OWNED



04.12.2021 2019 DALZELLE

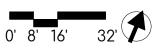




ADJACENT ZONED R-2 VACANT

ADJACENT ZONED M-3

VACANT COMMERCIAL FORD MOTOR COMPANY OWNED



04.12.2021 2019 DALZELLE



PROJECT SUMMARY

PROJECT NARRATIVE

Addition of 6 townhouses to the combined site to form a residential court. Existing buildings are residential and vary from 2 to 3 stories. New townhouses will be 3 stories in height with parking on lower level. Common ammenities include a garden, grill area and fire pit gathering space.

PROPOSED SITE

- 16,250sf total combined parcel area
- 4,181sf existing building footprints
- 3,395sf new building footprint
- Lot Coverage 46%
- Floor Area Ratio (FAR): 1.01
- Recreational Space Ratio (RSR): 0.39 (6,430sf rec area / 16,460sf gross area)

PROPOSED NEW BUILDING

- 10,185sf total new building (3,395sf Footprint)
- 3 stories, 33' height to parapet
- 6 residential 2-bedroom townhouses

PARKING

• 1 Garage parking space per unit

COMMUNITY COURT

- Shared Gathering Fire Pit
- Shared Green Yard Space
- Community Garden Beds







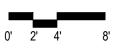




PROPOSED BUILDING

PROPOSED ELEVATIONS

COMMUNITY SPACE











COMMUNITY SPACE

PROPOSED BUILDING

EAST (VERMONT) ELEVATION - PROPOSED INTERIOR

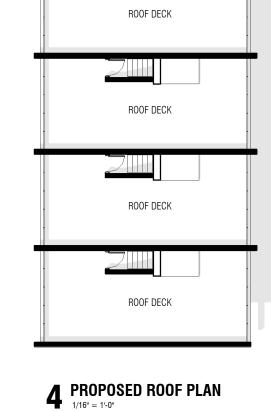






HDC9 04.22.2021 2019 DALZELLE



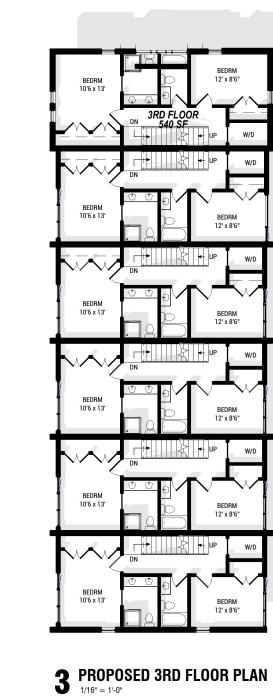


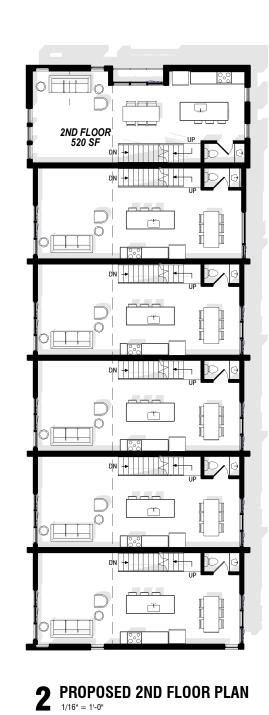
ROOF DECK

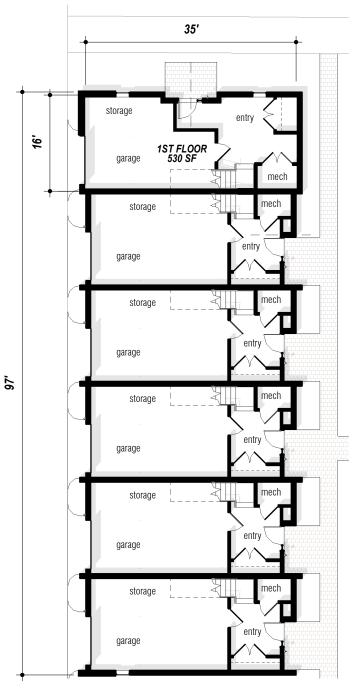
ROOF DECK

2000 E

200







DALZELLE ST

PROPOSED 1ST FLOOR PLAN 1/16" = 1'-0"





04.22.2021 HDC11



3D VIEW FROM CORNER OF VERMONT & DALZELLE (LOOKING SOUTHWEST)



HDC12 04.22.2021 2019 DALZELLE



3D VIEW FROM CORNER OF WABASH & DALZELLE (LOOKING SOUTHEAST)




HDC13 04.22.2021 2019 DALZELLE



HARDI ARTISAN 6" LAP SIDING (SMOOTH) WITH MITERED CORNERS COLOR SHERWIN WILLIAMS NEEDLEPOINT NAVY

SIDING



BOWERSTON BLUSH BUFF SMOOTH WITH FLASH VERTICAL ACCENT BANDS

BRICK







CLOPAY RESIDENTIAL ALUMINUM GARAGE DOOR, MARVIN MODERN MULTI-SLIDE (3 PANEL & 2 PANEL) MARVING ULTIMATE SWING DOORS WITH GLASS, SOLID WOOD SWING ENTRY DOOR W/ SIDELITE



FLAT ALUMINUM BAR STOCK PAINTED BLACK

RAILINGS



DOORS



@ ENTRY DOORS TECHLIGHTING - LYFT CLEAR SCONCE



@ GARAGES TECHLIGHTING - WINDFALL DOWNLIGHT SCONCE

EXTERIOR LIGHT FIXTURES







MARVIN MODERN CASEMENT, SLIDING & FIXED WINDOW

WINDOWS

04.22.2021 HDC14

Modern, crisp lines and a slim profile combine in the handsome Windfall LED outdoor fixture. Indirect light bounces off the smooth, matte finish of the back plate to create a gentle glow for wayfinding in outdoor corridors and walkways.

Outstanding protection against the elements:

- Powder coat finishes
- Stainless Steel mounting hardware
- Impact-resistant, UV stabilized frosted acrylic lensing

SPECIFICATIONS

| DELIVERED LUMENS | 183.6 |
|-----------------------|---|
| WATTS | 20 |
| VOLTAGE | 120V, 277V |
| DIMMING | ELV |
| LIGHT DISTRIBUTION | Symmetric |
| MOUNTING OPTIONS | Wall |
| ССТ | 3000K |
| CRI | 80 |
| COLOR BINNING | 3-Step |
| BUG RATING | N/A |
| DARK SKY | Non-compliant |
| WET LISTED | IP65 |
| GENERAL LISTING | ETL, ADA |
| CALIFORNIA TITLE 24 | Can be used to comply with CEC 2019 Title 24 Part 6 for outdoor use. Registration with CEC Appliance Database not required. |
| START TEMP | -30°C |
| FIELD SERVICEABLE LED | Yes |
| CONSTRUCTION | Aluminum |
| HARDWARE | Stainless Steel |
| FINISH | Powder Coat |
| LED LIFETIME | L70; >60,000 hours |
| WARRANTY* | 5 years |
| WEIGHT | 5 lbs. |
| | |



WINDFALL shown in black

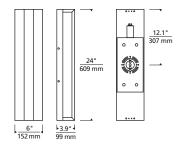


WINDFALL shown in silver

* Visit techlighting.com for specific warranty limitations and details.

ORDERING INFORMATION

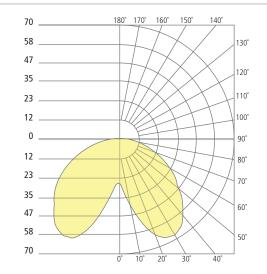
| PRODUCT | FINISH | LAMP |
|----------|-------------------|--|
| 700OWWND | B BLACK SILVER | LED & LED 80CRI, 3000K, 120V LED 80CRI, 3000K, 277V |



Windfall

PHOTOMETRICS*

| Total Lumen Output: | 183.6 |
|---------------------|-------|
| Total Power: | 20 |
| Luminaire Efficacy: | 84 |
| Color Temp: | 3000K |
| CRI: | 80 |
| BUG Rating: | N/A |



PROJECT INFO

FIXTURE TYPE & QUANTITY

(I)

JOB NAME & INFO

@ 2020 Tech Lighting, L.L.C. All rights reserved. The "Tech Lighting" graphic is a registered trademark. Tech Lighting reserves the right to change specifications for product improvements without notification.

NOTES

TECH LIGHTING

VISUAL COMFORT & CO.

7400 Linder Avenue, Skokie, Illinois 60077 T 847.410.4400

*For latest photometrics, please visit www.techlighting.com/OUTDOOR



Combining modern geometric design with unique diffuser materials, the Lyft wall sconce features a clear acrylic diffuser that adds sparkle to the illuminated area with highly effective light distribution. Available in two size and three finishes.

Outstanding protection against the elements:

- Powder coat finishes
- Stainless Steel mounting hardware
- Impact-resistant, UV stabilized frosted acrylic lensing

SPECIFICATIONS

| DELIVERED LUMENS | 215 |
|-----------------------|---|
| WATTS | 9.9 |
| VOLTAGE | Universal 120V-277V, with integral transient 2.5kV surge protection (driver) |
| DIMMING | 0-10, ELV |
| LIGHT DISTRIBUTION | Symmetric |
| MOUNTING OPTIONS | Wall |
| PERFORMANCE OPTIONS | In-Line Fuse / Surge Protector |
| ССТ | 2700K, 3000K or 4000K |
| CRI | 80 |
| COLOR BINNING | 3 Step |
| BUG RATING | B0-U3-G1 |
| DARK SKY | Non-Compliant |
| WET LISTED | IP65 |
| GENERAL LISTING | ETL |
| CALIFORNIA TITLE 24 | Can be used to comply with CEC 2019 Title 24 Part 6 for outdoor use. Registration with CEC Appliance Database not required. |
| START TEMP | -30°C |
| FIELD SERVICEABLE LED | Yes |
| CONSTRUCTION | Aluminum |
| HARDWARE | Stainless Steel |
| FINISH | Powder Coat |
| LED LIFETIME | L70; >60,000 Hours |
| WARRANTY* | 5 Years |
| WEIGHT | 5.2 lbs. |
| | |



LYFT 12 shown with clear lens, bronze



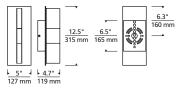
LYFT 12 shown with clear lens, charcoal

* Visit techlighting.com for specific warranty limitations and details.

ORDERING INFORMATION

| PRODUCT | CRI/CCT | LENGTH | LENS | FINISH | VOLTAGE | DISTRIBUTION | OPTIC | DNS |
|----------|---|---------------|---------|---|----------------------|--------------|------------------|---|
| 700OWLYT | 827 80 CRI, 2700K830 80 CRI, 3000K840 80 CRI, 4000K | 12 12" | C CLEAR | B BLACKZ BRONZEH CHARCOAL | UNV 120V–277V | S SYMMETRIC | LF SP LFSP | NONE IN-LINE FUSE SURGE PROTECTION IN-LINE FUSE & SURGE PROTECTION |

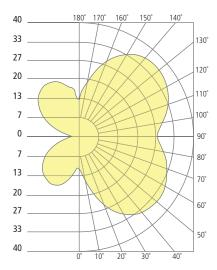




Lyft 12

PHOTOMETRICS*

| LYFT 12 CLEAR | |
|---------------------|----------|
| Total Lumen Output: | 215 |
| Total Power: | 9.9 |
| Luminaire Efficacy: | 21.5 |
| Color Temp: | 3000K |
| CRI: | 80 |
| BUG Rating: | B0-U3-G1 |



PROJECT INFO

FIXTURE TYPE & QUANTITY


JOB NAME & INFO

NOTES

TECH LIGHTING

VISUAL COMFORT & CO.

7400 Linder Avenue, Skokie, Illinois 60077 T 847.410.4400



 \odot 2020 Tech Lighting, L.L.C. All rights reserved. The "Tech Lighting" graphic is a registered trademark. Tech Lighting reserves the right to change specifications for product improvements without notification.

*For latest photometrics, please visit www.techlighting.com/OUTDOOR

1 BY COUNCIL MEMBER _____:

| 2 | AN ORDINANCE to amend Chapter 50 of the 2019 Detroit City Code, Zoning, by | |
|----|--|--|
| 3 | amending Article XVII, Zoning District Maps, Section 50-17-44, District Map No. 42, to revise | |
| 4 | the existing R2 (Two-Family Residential) zoning classification to the PD (Planned Development) | |
| 5 | zoning classification for four parcels commonly known as 2075, 2081, 2087, and 2099 Vermont | |
| 6 | Street. | |
| 7 | IT IS HEREBY ORDAINED BY THE PEOPLE OF THE CITY OF DETROIT THAT: | |
| 8 | Section 1. Chapter 50 of the 2019 Detroit City Code, Zoning, Article XVII, Zoning District | |
| 9 | Maps, Section 50-17-44, District Map No. 42, is amended as follows: | |
| 10 | CHAPTER 50. ZONING | |
| 11 | ARTICLE XVII. ZONING DISTRICT MAPS | |
| 12 | Sec. 50-17-44. District Map No. 42. | |
| 13 | (1) The existing R2 Two-Family Residential District zoning classification is revised to | |
| 14 | the PD Planned Development District zoning classification for the properties being part of the | |
| 15 | block generally bounded by Dalzelle Street to the north, Vermont Street to the east, Marantette | |
| 16 | Street to the south, and Wabash Street to the west, commonly identified as 2075, 2081, 2087, and | |
| 17 | 2099 Vermont Street, , more specifically described as: | |
| 18 | W VERMONT N 25 FT OF 37 SUB OF PT OF O L NO 1 LAFFERTY FARM L1 P193 | |
| 19 | <u>PLATS, W.C.R. 8/21 25 X 130</u> | |
| 20 | W VERMONT S 25 FT 34 SUB OF PT OF O L NO 1 LAFFERTY FARM L1 P193 | |
| 21 | PLATS, W.C.R. 8/21 25 X 130 | |
| 22 | W VERMONT N 25 FT 34 SUB OF PT OF O L NO 1 LAFFERTY FARM L1 P193 | |
| 23 | PLATS, W.C.R. 8/21 25 X 130 | |

- W VERMONT 31 SUB OF PT OF O L NO 1 LAFFERTY FARM L1 P193 PLATS.
 W.C.R. 8/21 50 X 130
- 3 (2) All development within the PD Planned Development District zoning classification 4 described herein must be in accordance with the site plans, elevations, and other components of 5 the development proposal for the 'Dalzelle Court' project, as drawn by Push Design LLC, dated 6 April 8, 2024, and must be subject to the following condition:
- 7 (i) <u>All final site plans, elevations, lighting, landscape and signage plans are subject to</u>
 8 <u>review and approval by the City Planning Commission staff prior to submitting any</u>
 9 applications for applicable building or construction permits.

10 Section 2. All ordinances or parts of ordinances in conflict with this ordinance are 11 repealed.

12 Section 3. This ordinance is declared necessary for the preservation of the public peace,

13 health, safety, and welfare of the people of the City of Detroit.

Section 4. This ordinance shall become effective on the eighth (8th) day after publication
in accordance with Section 401(6) of Public Act 110 of 2006, as amended, M.C.L. 125.3401(6)
and Section 4-118, paragraph 3 of the 2012 Detroit City Charter.

Approved as to Form: Corporation Gounsel

2



PLANNING AND DEVELOPMENT DEPARTMENT Coleman A. Young Municipal Center 2 Woodward Avenue, Suite 808 Detroit, Michigan 48226 Phone 313•224•1339 www.detroitmi.gov

- TO: Mr. Marcell Todd, Director, City Planning Commission
- **FROM**: Greg Moots, Planning and Development
- **RE**: Master Plan Interpretation for **Rezoning**
- **DATE**: June 27, 2023
- RE: <u>Master Plan of Policies</u> review of the request to show a PD (Planned Development District) zoning classification where an R2 (Two-family residential District) is currently shown on four parcels commonly known as 2099, 2087, 2081, and 2075 Vermont Street

Dear Mr. Todd:

Pursuant to the City of Detroit's City Charter (Sections 6-202 and 6-204), the Planning and Development Department (P&DD) submits the following review of the proposed rezoning. The proposed map amendment is at the request of the Detroit City Planning Commission.

Location

The four subject parcels (2099, 2087, 2081, and 2075 Vermont Street) are located south of Dalzelle Street and west of Rosa Parks Boulevard.

Existing Site Information

The area is approximately 0.4 acres in size and contains three historic homes—a five-unit multiple-family dwelling and two single-family dwellings.

Surrounding Site Information

North: R2 – mixed residential East: M3 – vacant, under construction South: R2 – Two-family home West: R2 – Commercial and residential

Project Proposal

The rezoning is being requested to permit the development of a multiple-family residential building that would consist of five townhouse units and three stacked apartment units along the alley property line. The street side of the site contains three historic homes—a five-unit multiple-family dwelling and two single-family dwellings. The total development as proposed would include 15 units.

DALZELLE COURT

PROPOSED MULTI-FAMILY DEVELOPMENT



3D STREETVIEW




OWNER/ DEVELOPER

CORKTOWN HISTORIC DEVELOPMENTS, LLC 2014 Wabash St, Detroit, MI Drake@corktownhd.com

ARCHITECT PUSH DESIGN, LLC 2255 Wabash St, Detroit, MI nikki@PUSHDetroit.com

CONSULTANT PARKSTONE DEVELOPMENT PARTNERS tonja@parkstonedevelopment.com



AERIAL LOCATION MAP

- 2019 Dalzelle: Existing 3-story house

These (3) existing buildings are undergoing renovations previously approved by HDC. New building to occupy the rear of these 3 lots.

All (4) existing parcels to be combined. Rezoning application has been submitted.

- at current 2075 Vermont lot.
- (demolished ~2015)(HDC2).

- COVE A0-0 A0-1 PROJ SITE A0-2 SITE A0-3 SUR A0-4 A0-5 SITE A0-5b SITE EXIST A0-6 A0-7 PROF A0-8



NEW TOWNHOUSE & APARTMENT DEVELOPMENT 2019 DALZELLE, DETROIT MI

EXISTING CONDITIONS DESCRIPTION

- 2087 Vermont: Existing 2-story house
- 2081 Vermont: Existing 2-story house

• 2075 Vermont: Vacant lot with grass. Existing south lot line wood fence line to remain.

PROJECT DESCRIPTION

• New 3-story townhouse building with 6 residential 2-bedroom townhouses located facing Dalzelle Street where previous apartment house stood. Garage parking under structure at first level accessed via alley. Future community space

DETAILED SCOPE OF WORK

• This new building returns the historic density to this area as per the 1938 & 1951 Sanborn maps (HDC1) and apartment building that previously occupied the site

• The front setback aligns with the adjacent house on Dalzelle.

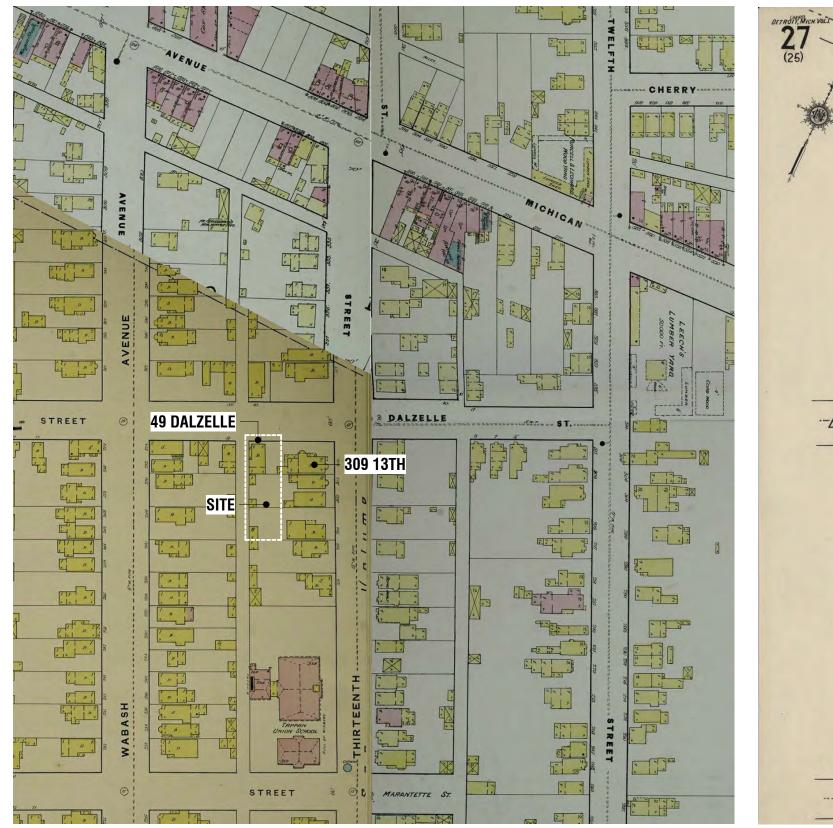
• The massing is consistent with other multi-family masonry dwellings in the area such as 2074 Wabash which is a 3-story apartment building occupying much of its lot. (Indicated on the aerial to the left.)

• The materials of the proposed building incorporate both masonry brick and horizontal siding which are both present on the block. Fenestration is primarily vertical openings. • Dalzelle facade with first floor entry reflects the apartment house previously on-site and others on Dalzelle.

SHEET LIST

| COVER | A0-9 | PROPOSED ELEVATIONS |
|---------------------|-------|----------------------|
| PROJECT INFORMATION | A0-10 | PROPOSED ELEVATIONS |
| SITE HISTORY | A0-11 | PROPOSED FLOOR PLANS |
| SITE HISTORY | A0-12 | 3D BIRDS EYE VIEW |
| SURVEY | A0-13 | 3D STREET VIEWS |
| SITE PHOTOS | A0-14 | 3D STREET VIEWS |
| SITE PHOTOS | A0-15 | MATERIALS |
| EXISTING SITE PLAN | A0-16 | 3D STREET VIEWS |
| PROPOSED SITE PLAN | A0-17 | SHADOW STUDY |
| PROPOSED SITE PLAN | | |

04.03.2024 AU-2019 DALZELLE



1884 & 1887 DETROIT SANBORN MAPS

- 49 DALZELLE ST- SINGLE-STORY DWELLING W/ SHINGLE ROOF
- 309 13TH ST TWO-STORY DWELLING W/ SHINGLE ROOF
- 307- 297 13TH ST SINGLE-STORY DWELLINGS W/ SHINGLE
- **ROOFS & OUTBUILDINGS AT REAR**



1921DETROIT SANBORN MAP

an ---- B'BPLPL -

402021-2019 DALZELLE

• 2021-2019 DALZELLE ST - TWO-STORY FLAT-ROOFED FRAMED BUILDING W/ CENTER MASONRY WALL & TWO-STORY REAR PORCHES

5

MICHIGAN

DALZELLE

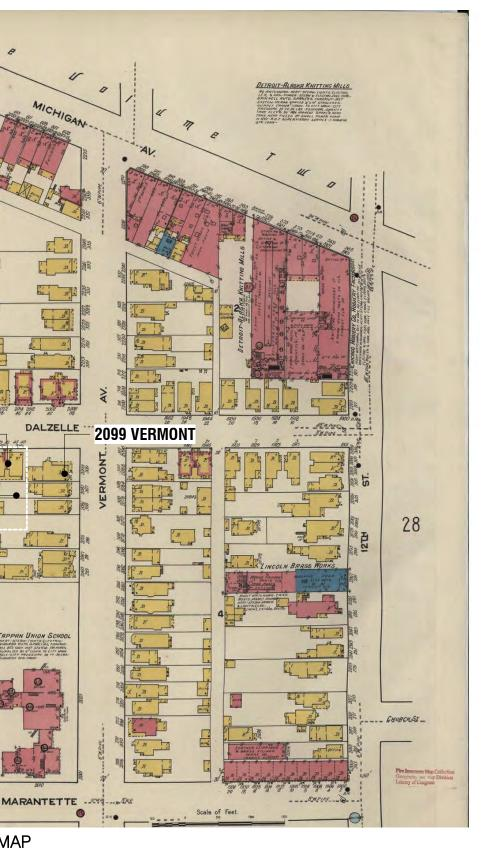
0

10 57 45 43

SITE

- 2099 VERMONT ST TWO-STORY DWELLING W/ SHINGLE ROOF
- 2075-2087 VERMONT ST SINGLE-STORY DWELLINGS W/ SHINGLE ROOFS & OUTBUILDINGS AT REAR

SITE HISTORY



04.03.2024 2019 DALZELLE

A0-2





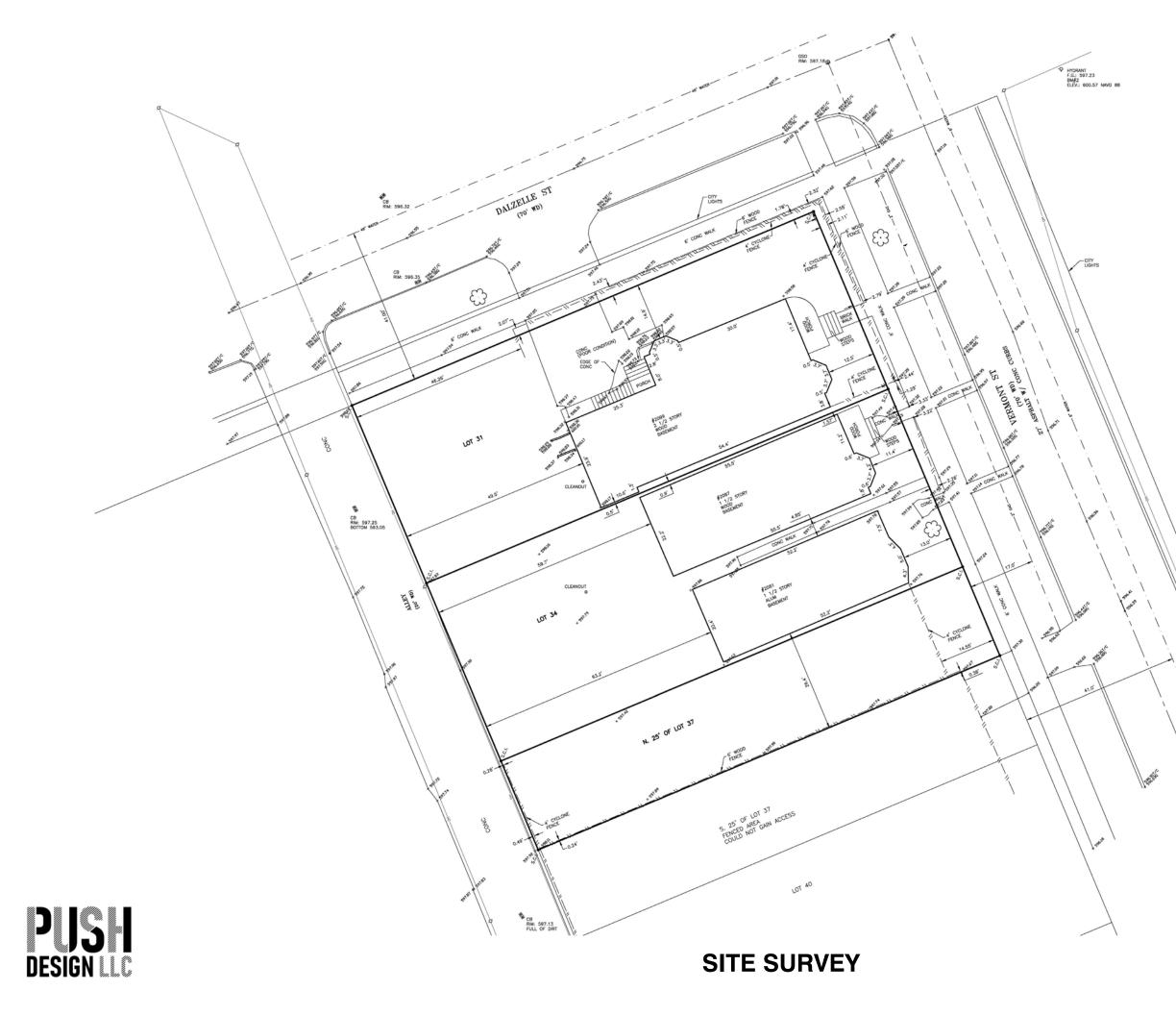
SITE HISTORY

MAY 2019

PREVIOUS 4 UNIT APARTMENT BUILDING ON SITE

JUNE 2013

04.03.2024 2019 DALZELLE AO-3







LOOKING EAST

LOOKING SOUTH



SITE PHOTOS

04.03.2024 2019 DALZELLE A0-5



LOOKING WEST



SITE PHOTOS

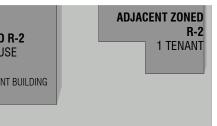
04.032024 2019 DALZELLE A0-5b

ADJACENT ZONED R-2 MULTI-FAMILY USE

2000 DALZELLE EXISTING 2 STORY APARTMENT BUILDING 4 UNITS

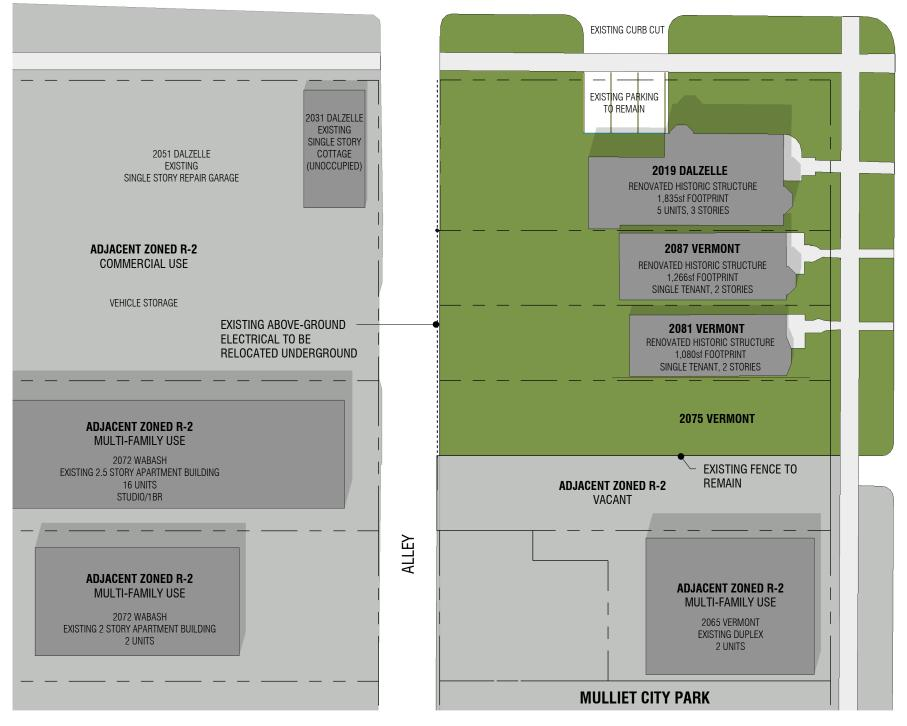
ADJACENT ZONED R-2

VACANT



ADJACENT ZONED R-2 MULTI-FAMILY USE 2030 DALZELLE EXISTING 2 STORY APARTMENT BUILDING 4 UNITS

DALZELLE ST





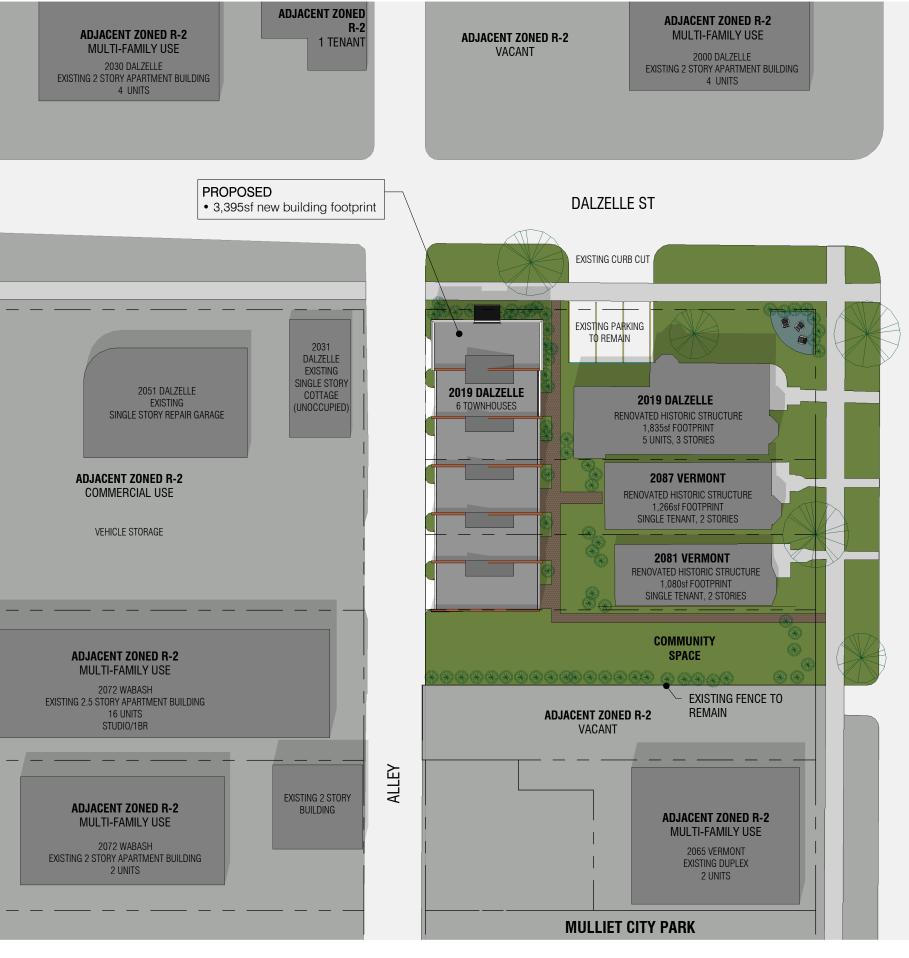
VERMONT ST

ADJACENT ZONED R-2 COMMERCIAL USE

VACANT

ADJACENT ZONED M-3 VACANT COMMERCIAL FORD MOTOR COMPANY OWNED







PROPOSED SITE PLAN

VERMONT ST

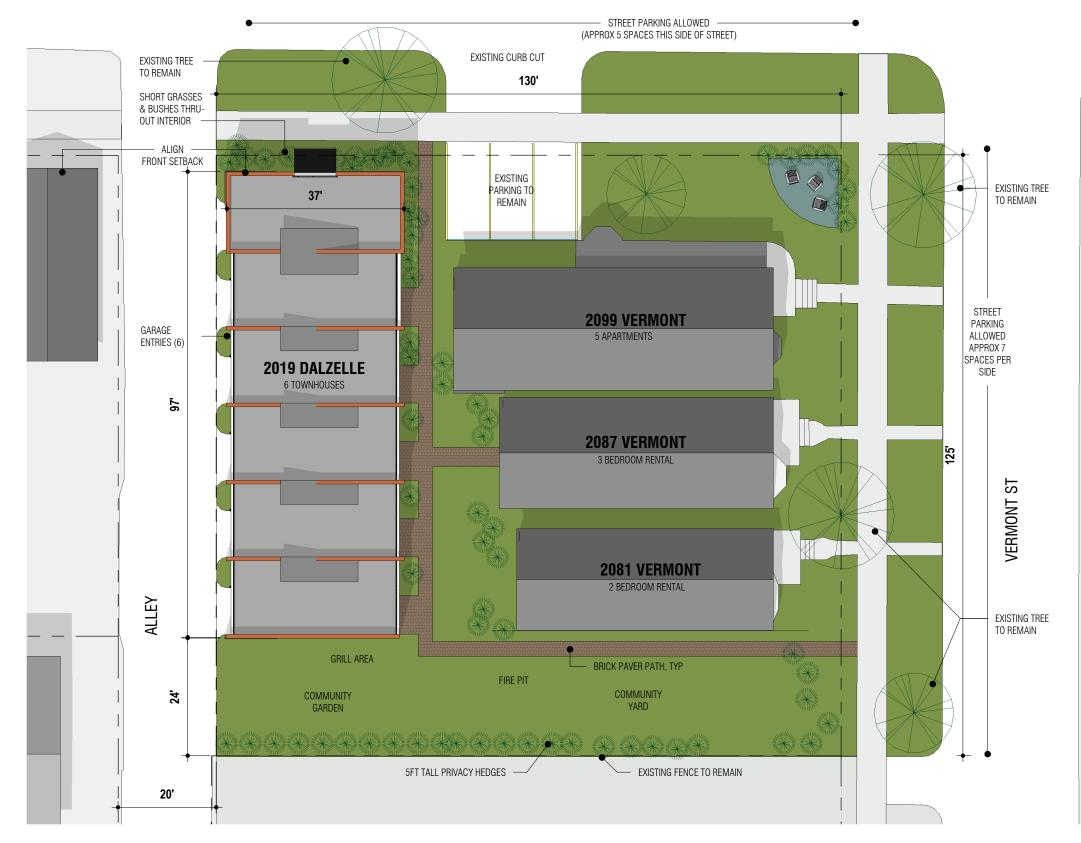
ADJACENT ZONED R-2 COMMERCIAL USE

VACANT

ADJACENT ZONED M-3 VACANT COMMERCIAL FORD MOTOR COMPANY OWNED



DALZELLE ST





PROPOSED SITE PLAN

PROJECT NARRATIVE

Addition of 6 townhouses to the combined site to form a residential court. Existing buildings are residential and vary from 2 to 3 stories. New townhouses will be 3 stories in height with parking on lower level.

Common ammenities include a garden, and green lawn gathering space.

PROPOSED SITE

- 16,250sf total combined parcel area
- 4,181sf existing building footprints
- 3,395sf new building footprint
- Lot Coverage 46%
- Floor Area Ratio (FAR): 1.01
- Recreational Space Ratio (RSR): 0.39
- (6,430sf rec area / 16,460sf gross area)

PROPOSED NEW BUILDING

- 10,185sf total new building (3,395sf Footprint)
- 3 stories, 33' height to parapet
- 6 residential 2-bedroom townhouses

PARKING

- 1 Garage parking space per unit
- Approx 12 street parking spots bordering property.

COMMUNITY COURT

- Shared Green Yard Space
- Tenant Amenities

SUSTAINABILITY & EFFICIENCY

- Install EV charging stations in garages and at street in agreement with City of Detroit.
- High-efficiency Heat Pumps
- 100% electric development. No natural gas.



A0-8



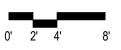






PROPOSED ELEVATIONS

COMMUNITY SPACE



A0-9 04.03.2024 2019 DALZELLE







COMMUNITY SPACE

PROPOSED BUILDING

EAST (VERMONT) ELEVATION - PROPOSED INTERIOR

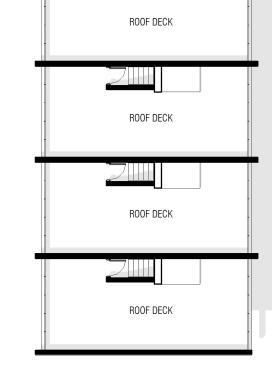






04.03.2024 2019 DALZELLE A0-10





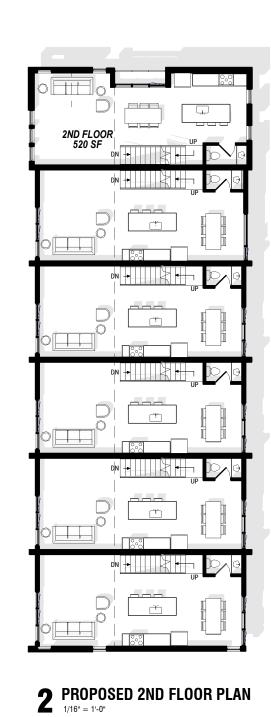
4 PROPOSED ROOF PLAN 1/16" = 1'-0"

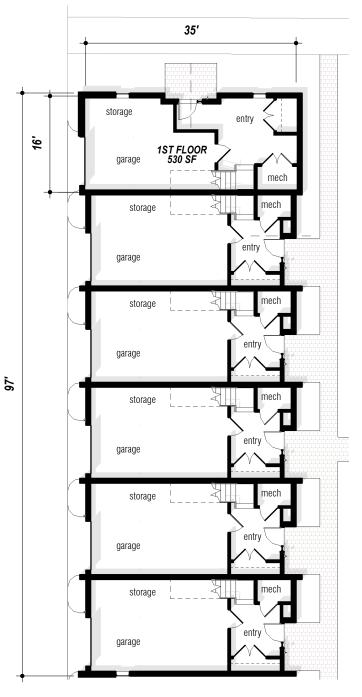
ROOF DECK

ROOF DECK

200







DALZELLE ST

PROPOSED 1ST FLOOR PLAN 1/16" = 1'-0"



AERIAL VIEW SHOWING PROPOSED CONSTRUCTION

04.03.2024 2019 DALZELLE A0-12



3D VIEW FROM CORNER OF VERMONT & DALZELLE (LOOKING SOUTHWEST)





3D VIEW FROM CORNER OF WABASH & DALZELLE (LOOKING SOUTHEAST)






DOORS

CLOPAY RESIDENTIAL ALUMINUM GARAGE DOOR, MARVIN MODERN MULTI-SLIDE (3 PANEL & 2 PANEL) MARVING ULTIMATE SWING DOORS WITH GLASS, SOLID WOOD SWING ENTRY DOOR W/ SIDELITE




















FLAT ALUMINUM BAR STOCK


PAINTED BLACK

RAILINGS









BRICK





@ ENTRY DOORS TECHLIGHTING - LYFT CLEAR SCONCE



@ GARAGES TECHLIGHTING - WINDFALL DOWNLIGHT SCONCE

EXTERIOR LIGHT FIXTURES







MARVIN MODERN CASEMENT, SLIDING & FIXED WINDOW

WINDOWS



3D VIEW FROM VERMONT ST (LOOKING WEST)





3D AERIAL VIEW - WINTER SOLTICE (DEC 21)









3D AERIAL VIEW - SPRING EQUINOX (MARCH 21)

Interpretation

Impact on Surrounding Land Use

The rezoning of the site to permit eight additional units should not have a significant impact on the adjacent residential developments. With access to the new residential building from the alley, it should not add significant traffic or other problems to the area. The building proposed in the PD fit with the scale of the area.

Impact on Transportation

Under the R2 zoning, a maximum of eight units could be developed. The additional units should not add a significant amount of traffic to the area, as the surrounding streets have the capacity for the few potential cars. Bus routes run to the south on Bagley Street and to the north on Michigan Avenue.

Master Plan Interpretation

The site is designated Low - Medium Density Residential (RLM) in the Master Plan's Corktown neighborhood. These areas "... should have an overall density of 8 to 16 dwelling units per net residential acre. The areas are often characterized by two or four family homes with small yards, on-street parking or garages with alley access.". The proposed rezoning is generally **consistent** with the Master Plan designation, as the overall density of the larger area would not increase significantly and the overall character would not change.

Respectfully Submitted,

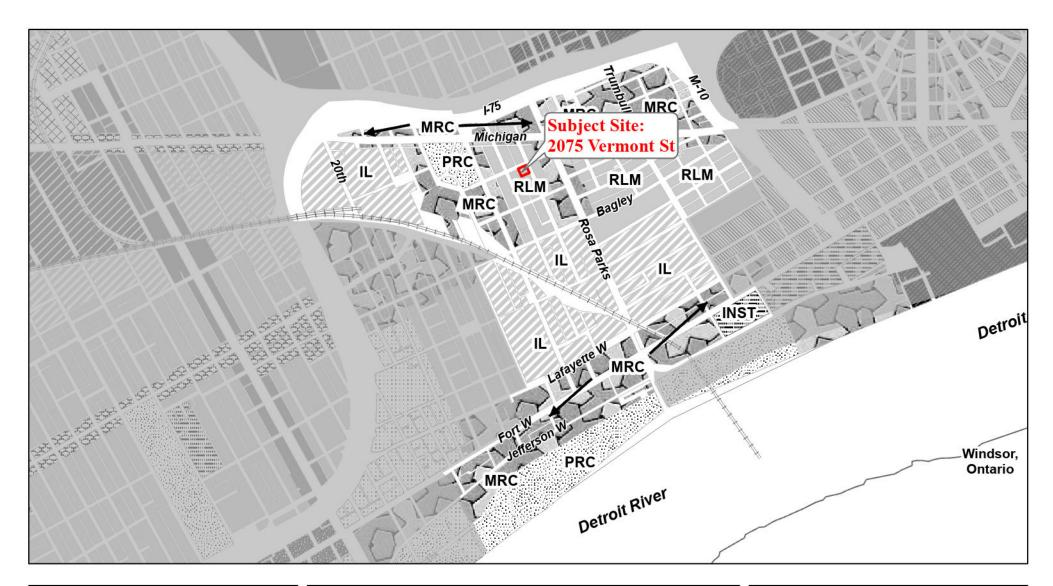
ogny MOTS

Gregory Moots Planning and Development Department

<u>Attachments</u> Future General Land Use Map:

Map 4-2B, Neighborhood Cluster 4, Corktown

CC: Karen Gage Antoine Bryant, Director



Map 4-2B

City of Detroit Master Plan of Policies

Neighborhood Cluster 4 Corktown



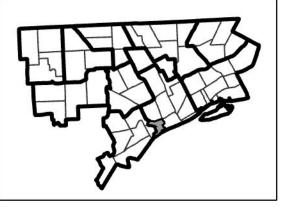
Future Land Use

Low Density Residential (RL)
 Low / Medium Density Residential (RLM)
 Medium Density Residential (RM)
 High Density Residential (RH)
 Major Commercial (CM)
 Retail Center (CRC)
 Neighborhood Commercial (CN)
 Thoroughfare Commercial (CT)

Special Commercial (CS)

General Industrial (IG)

Distribution / Port Industrial (IDP) Mixed - Residential / Commercial (MRC) \propto Mixed - Residential / Industrial (MRI) Mixed - Town Center (MTC) Recreation (PRC) ∇ Regional Park (PR) \boxtimes Private Marina (PRM) Airport (AP) ST. Cemetery (CEM) Institutional (INST)



Good Afternoon,

I'm writing in regards to the NOTICE OF PUBLIC HEARING: PARKSTONE DEVELOPMENT PARTNERS ON BEHALF OF CORKTOWN HISTORIC DEVELOPMENTS, LLC - 2099, 2087, 2081, 2075 VERMONT STREET REZONING REQUEST

Unfortunately, I will be traveling this week during the public hearing and will not be present to publicly comment, however, I'm writing to address some issues I see with the proposal of rezoning this site.

First, I am a longtime resident of the neighborhood for 12+ years and live on the property diagonally adjacent (2060 Wabash) to the site. In addition, I am an architect and developer and have built an ADU located at the back of my own property with BZA approval.

With this in mind, I am not opposed to the development and densification of the neighborhood in general, however, I am opposed to the rezoning of a functioning R1/R2 neighborhood core in an effort to maximize profit and square footage as a principle of development rather than a tool to develop quality of life.

The neighborhood currently operates on the city's oldest sewer system - a very delicate one. The alley that this project is proposed to be built along is struggling to drain water with every heavy rain - climate change is only going to make this worse in the coming future. Thousands of dollars worth of damage to basements and owners in basement units have been displaced within in the past 4 years directly next to this site. In addition, within the past year we have experienced exponentially more brown/blackouts than the entire 12 years I have lived here combined.

The Michigan Central development, while not yet open, has already stressed our existing utilities, sewers, electrical system, and off-street parking supply. With this in mind, the city has yet to plan a strategy to address the estimated 2500-5000 people that will undoubtly park in the neighborhood in addition to the new parking garage.

I cannot see how 15 units on these tiny lots are going to support the code requirement of 1.5 minimum parking spaces per unit (22-23 spaces in all for 15 units as requested in the proposal), nor the maximum building area requirements which establishes outdoor space to all tenants. As a developer, it seems irresponsible and without foresight to deny ones tenants of these quality of life requirements.

However, my most immediate concern is the future of the R1/R2 zoning that make up the urban fabric of Detroit as a whole. While densification can and may be a goal, Detroit is a different kind of city that stands out for its individuality and value placed on the "home", unlike many other cities of its size. The rezoning of R1/R2 parcels will establish a dangerous precedent to other developers that it's acceptable in the City of Detroit to rezone whatever lot a developer owns. Zoning gives our neighborhoods order, provides spaces for character, individuality, and creates the atmosphere that gives Corktown its appeal and reputation. I urge you to help protect these qualities and values, not just for this neighborhood but for all like it.

On a final note, the larger corner building on this site has already turned the existing single family victorian home into a 5-unit multi-family building. I can't remember a public hearing to rezone this after Corktown Historic Developments bought the lots and redeveloped this property, but it seems developers have already pushed the zoning here.

I urge you to consider my points and to perhaps offer a alternative option - an ADU or carriage house with parking below and just 1 unit above per lot would be better suited to develop the lots and maintain the R1/R2 with a variance rather than a rezoning.

Thank you for your time,

Becky Nix 2060 Wabash St. Detroit, MI 48216

Becky Nix

bioLINIA c (313)330 2443 www.bioLINIA.com From:Kelly Larson <kelly_larson@att.net>Sent:Thursday, January 18, 2024 2:46 PMTo:CPC MailboxSubject:[EXTERNAL] Public comment - Corktown Historic Developments, LLC PD request

City Planning Commission Meeting January 18, 2024 5:15 hearing

Dear Commissioners,

I own 2000 Dalzelle, 4-unit apartment building across the street from the proposed Dalzelle Court. I welcome the addition of new residential units and new development to the area but I do have concerns about the lack of sufficient parking spaces in this proposal.

It is my understanding that the proposed parking spaces for Dalzelle Court project may not be free to the tenants.

I don't believe that providing parking spaces for a price would work in this area, since charging for parking acts as a disincentive as long as there is free street parking nearby. Street parking has been steadily increasing along Dalzelle.

The city is also in the middle of a temporary 2-way traffic trial on Dalzelle and Marantette that started a couple of months ago. If it remains, the increase in cars parked on both sides of Dalzelle would make traffic and parking on that street much more treacherous.

To avoid contributing to increased parking and traffic difficulties, I would ask that Dalzelle Court at least abide by the parking requirements and provide the minimum .75 parking spaces per unit and to make them free of charge.

Thank you, Kelly Larson 2000 Dalzelle City Planning Commission Meeting February 1, 2024 6:15 hearing

Dear Commissioners,

Thank you for your thoughtful comments and questions at the January 18th CPC meeting regarding Dalzelle Court on Vermont Street in Corktown. My husband and I own 2000 Dalzelle, across from the project.

I was unclear about what the CPC could address in a hearing and kept my public comments at the last meeting to potential parking issues, but since Vice Chair Markowicz, in her comments, brought to light exactly the kinds of additional thoughts I was having, size of building and its immediate surrounding impact, I wanted to express my support for hers and other's sentiments as well as cite other specific concerns.

Oversized - This development feels as though it is being squeezed onto this property. I would want more for this neighborhood and believe it deserves something more in scale to surrounding houses.

Construction impact - At the last meeting when the developer replied that leases will end and his tenants will move on from 2019 Vermont in response to a commissioner's question about negative construction impacts on his current tenants, I was a bit shocked. He may not be concerned with losing tenants for his property but I am for mine.

Should contractors stray from the rules and regulations, which can happen, will there be a local contact for residents for addressing issues?

Would prefer to hear definitive answers on the following -

- Was the HDC approval for this project's current size and shape?
- Since this is a PD, is there a requirement to provide a dumpster and proper enclosure?
- Are the townhouses for rent or sale?
- If rental, how much will they rent for? (This was asked at the previous hearing and no number was given.)
- Still unclear on parking: the consultant said it was 1:1. But if we're referring to the entire site as a PD, it appears there are 15 units and 9 spaces.
- There is a walk-up 4th floor in the plans. What is the intent for the roof access? Will there be a structure? Will the building appear to be 3 floors but actually be 4?

• Will there be dedicated parking for construction workers?

I am taking another turn at public comment because I am concerned about the construction impact on my tenants and neighbors and want clarification. I am in support of more residential units. I just really want to make sure the developers are ensured to follow the rules and be good neighbors.

Thank you so much for your thoughtful consideration, Kelly Larson Owner, 2000 Dalzelle St. June 28, 2023 City of Detroit City Planning Commission 208 Coleman A. Young Municipal Center Detroit, Mi. 48226 Re: Corktown Zoning Classification

To Whom it May Concern:

This letter is **opposition** to the proposed amendment to the Detroit City Code. The classification of a Planned development is correct for what they propose, but it is not justified in that area and the classification of R2 is correct. I urge the planning commission to retain the R2 classification, for it is correct and should be upheld to stabilize the neighborhood.

I own the property next to this proposal at 2051 Dalzelle, and have been on that site since 1966. I can tell you first-hand what they propose is denser, larger and taller than anything that was constructed in the early 1900's, prior to any concise plan. This proposal is out of character for this neighborhood, especially one with a Historic designation.

Currently they operate 7 units on that side. At the time of purchase the site operated 3 units. If the proposal is approved, they will operate 15 units in a R2 district. This is even more dense than what they proposed to the Historic Commission. There is one building in the area with 16 units, but that was constructed in the early 1900, prior to any master plan and should not be used as justification for this proposal.

As of this date I have never been contacted by any representative of the Parkstone Development Partners or Corktown Historic Developments regarding this proposal although my property is within 20 feet. Additionally, I know of 3 additional owners of property with direct view of this development that have not contacted. This may not be required, but it speaks volumes to their character.

This development certainly falls within the classification of Planned Development but it does not belong on that site or in my neighborhood. It is the responsibility of the Planning Commision to preserve my neighborhood.

Arnold Carpen 2051 Dalzelle Detroit, Mi.